2021.018

Project Number:



Planning and Zoning Division 44 E. Downer Place, Aurora, IL 60507-2067 phone (630)256-3080 fax (630)-256-3089 email COAPlanning@aurora-il.org

Land Use Petition

Subject Property Information

Address/Location: east of US Route 30, south of Wolf's Crossing, north of 111th Street and West of Canadian National

rail line

Parcel Number(s): 01-17-100-021; 01-17-100-023; 01-18-200-001; 01-18-200-002; 01-18-200-003; 01-18-100-010; 01-

18-400-005: 01-18-400-006

Petition Request(s)

Requesting approval of a Preliminary Plat for Lincoln Prairie Subdivision located east of US Route 30, south of Wolfs Crossing, north of 111th Street and West of Canadian National rail line

Requesting approval of a Preliminary Plan for Lincoln Prairie Subdivision located east of US Route 30, south of Wolf's Crossing, north of 111th Street and West of Canadian National rail line.

Attachments Required

(a CD of digital files of all documents are also required)

Development Tables Excel Worksheet -

digital only (1-0)

Contact Worksheet (1-5)

Filing Fee Worksheet (1-6) Qualifying Statement (2-1) Plat of Survey (2-1)

Legal Description (word and pdf) (2-1)

Letter of Authorization (2-2)

Fire Access Plan (2-6)

Preliminary Engineering Plans (2-16)

Stormwater Permit Worksheet and

Application (1-14)

Stormwater Report (2-10) Wetland Determination

Drain Tile Survey

Project Information Sheet

Preliminary Plan (2-8) Preliminary Plat (2-9)

Petition Fee: \$4,250.00 (Payable to The City of Aurora)

I hereby affirm that I have full legal capacity to authorize the filing of this Petition and that all information and exhibits herewith submitted are true and correct to the best of my knowledge. The Authorized Signatory invites City representatives to make all reasonable inspections and investigations of the subject property during the period of processing this Petition.

*The Subject Property Owner must sign this form unless the Contact Person has been authorized to do so per a letter that is attached hereto. If Signator is NOT the Subject Property Owner a Letter of Aurhorization with owner's Name and contact information is required.

Authorized Signature:

Print Name and Company: 1

I, the undersigned, a Notary Public in and for the said County and State aforesaid do hereby certify that the authorized signer is personally known to me to be the same person whose name is subscribed to the foregoing instrument and that said person signed sealed and delivered the above petition as a free and voluntary act for the uses and purposes set forth.

Given under my hand and notary seal this 22

NOTARY PUBLIC SEAL

JOELLEN M. LEAVY OFFICIAL SEAL Notary Public, State of Illinois My Commission Expires

March 10, 2024

Notary Signature



Planning and Zoning Division 1 S. Broadway, 2nd Floor, Aurora, IL phone (630) 256-3080 fax (630) 256-3081 email COAPlanning@aurora-il.org



Filing Fee Worksheet

Project Number: 2021.018	Linear Feet of New Roadway:	25651
Petitioner: Pulte Home Company	New Acres Subdivided (if applicable):	472.70
Number of Acres: 472 69	Area of site disturbance (acres):	290.63

Number of	Street Frontages: 0.00		
Non-Profit	0		
Filling Fees Due at I	Land Use Petition:		
Request(s):	Preliminary Plan & Plat	\$ 4,250.00	
		\$ -	
	<u>Total:</u>	\$4,250.00	
This Calculato	r is for informational purposes only and all numbers are subject	to verification by the F	Review Planner.
Verified By:	Tracey Vacek	Date:	1/20/2021



Project Contact Information Sheet

Project Number: 2021.018

Pulte Home Company Petitioner Company (or Full Name of Petitioner): <u>Owner</u> First Name: James Initial: Last Name: Hamman Title: Company Name: Lincoln Prairie Aurora LLC Job Title: Manager Address: 6275 State Route 71 City: Oswego State: Zip: 60543 Email Address: Phone No.: 630-330-9317 Mobile No.: Main Contact (The individual that signed the Land Use Petition) Relationship to Project: Contract Purchaser Company Name: Pulte Home Group First Name: Matt Initial: Last Name: **Brolley** Title: Job Title: Land Entitlement Manager Address: 1900 E. Golf Rd., Suite 300 City: Schaumburg State: Zip: 60173 Email Address: matt.brolley@pultegroup.com Phone No.: 630-777-2973 Mobile No.: Additional Contact #1 Relationship to Project: Attorney Company Name: Rosanova & Whitaker, Ltd. First Name: Russell Initial: Last Name: Whitaker Title: Job Title: Attorney 127 Aurora Avenue Address: 60540 City: Naperville State: Zip: russ@rw-attorneys.com 630-355-46<u>00 ex</u> Mobile No.: Email Address: Phone No.: **Additional Contact #2** Engineer Relationship to Project: Manhard Consulting Company Name: First Name: Initial: Joe Last Name: Iovinelli Title: Job Title: Project Manager Address: 700 Springer Dr. State: City: Lombard IL Zip: 60148 Phone No.: jiovinelli@manhard.com Email Address: 630-925-1110 Mobile No.: **Additional Contact #3** Relationship to Project: Consultant Company Name: SEC Planning First Name: Peter Initial: Last Name: Verdicchio Title: Coordinator for Del Webb portions of the project Job Title: Address: Citv: State: Zip: Email Address: peterv@secplanning.com Phone No.: Mobile No.: Additional Contact #4 Relationship to Project: Company Name: First Name: Initial: Last Name: Title: Job Title: Address: City: State: Zip: Email Address: Phone No.: Mobile No.:

STATE OF ILLINOIS)
COUNTY OF WILL)
CITY OF AURORA)

<u>PETITION TO THE CITY OF AURORA PLANNING AND ZONING COMMISSION</u> <u>FOR APPROVAL OF LINCOLN PRAIRIE BY DEL WEBB</u>

THE UNDERSIGNED Petitioner, Pulte Home Company, LLC (hereinafter the "Petitioner" or "Pulte"), a Michigan limited liability company, respectfully submits this petition to the City of Aurora (the "City") for approval of Lincoln Prairie by Del Webb pursuant to the appropriate provisions of the City of Aurora's Municipal Code (hereinafter the "Code") for the property legally described on **Exhibit A** (the "Property") as depicted on the Preliminary Plan and Platy submitted herewith as **Exhibit B**.

Together with this Petition, Petitioner is seeking approval of Lincoln Prairie as shown on the General Land Use Plan as shown on the general Land Use plan attached hereto as **Exhibit C**. This General Land Use Plan consists of four (4) distinct areas: (a) Parcel A - Lincoln Crossing, a traditional single-family detached residential subdivision; (b) Parcel B - Lincoln Prairie by Del Webb, a 55+ age-restricted single-family detached residential subdivision; (c) Parcel C - two commercial parcels; and (d) Parcel D - two flex residential parcels.

In addition to the approval of Lincoln Prairie, Petitioner is seeking a Preliminary Plan and Plat of Subdivision for Lincoln Prairie by Del Webb as shown on **Exhibit B**..

BACKGROUND INFORMATION

- 1. The Owner of the Property is Lincoln Prairie Aurora LLC, an Illinois limited liability company having an office at 6275 State Route 71, Oswego, Illinois 60543 (the "Owner").
- 2. The contract purchaser and Petitioner herein is Pulte Home Company, LLC, a Michigan limited liability company having an office at 1900 E. Golf Road, Schaumburg, Illinois 60173.

- 3. The Property consists of approximately five hundred twenty-five (525) acres and is located south of Wolf's Crossing Road, east of Eola Road and US Route 30, North of 111th Street, and West of the Canadian National Railroad tracks.
 - 4. The existing land uses surrounding the Property are as follows:
 - a. North: PDD in Aurora for Multi-family residential uses (proposed Lincoln Crossing Subdivision); E-1 (Residential Rural) in Will County with Soccer Club and residences; A-1 (Agriculture) in Will County with Agricultural uses; I-1 (Limited Industrial) with light industrial uses.
 - b. East: A-1 (Agriculture) in Will County with utility, light industrial and railroad use; Residential in the City of Naperville.
 - c. South: PDD in Aurora for industrial uses (proposed Flex Residential); A-1 (Agriculture) in Will County with Agriculture and industrial uses.
 - d. West: PDD in Aurora with vacant land for industrial uses and commercial uses (proposed Flex Residential and Commercial uses).
- 5. Petitioner is under contract to purchase the Property in a number of phases as shown on the General Land Use Plan.

QUALIFYING STATEMENT

Pulte is seeking to develop the Property as a mixed-use development with traditional detached, single-family residences, 55+ age-restricted, detached single-family residences, commercial uses, and flexible residential parcels, developed as traditional residences or age-restricted residences, the determination as to which will be based on the market at the time of development. For Lincoln Prairie by Del Webb Pulte is seeking a Preliminary Plan and Plat of Subdivision.

Lincoln Prairie by Del Webb

As part of the development of Lincoln Prairie, Petitioner is seeking a Preliminary Plan and Plat for Lincoln Prairie by Del Webb, a 55+ age-restricted community consisting three phases of development as depicted on **Exhibit B**. The first phase will consist of one hundred fifty-two (152) detached single-family homes on approximately one hundred fourteen (114) acres.. The second phase will consist of one hundred seventy-seven (177) detached single-family homes on

approximately seventy-four (74) acres. The third phase will consist of two hundred twenty-one (221) single-family homes on approximately ninety-three (93) acres. In order to develop Lincoln Prairie by Del Webb, Petitioner is seeking the following lot dimensions, bulk regulations and encroachments as outlined below.

Petitioner respectfully requests the following for Parcel B, Lincoln Prairie by Del Webb:

- (i) A minimum lot area of 5,280 square feet;
- (ii) A minimum lot width of forty-four feet (44');
- (iii) Minimum one-story home of 950 square feet;
- (iv) Minimum greater than one-story home of 1,200 square feet;
- (v) A front yard setback of twenty feet (20');
- (vi) A side yard setback of five feet (5');
- (vii) A corner side yard setback of ten feet (10')
- (viii) A reverse corner side yard setback of fifteen feet (10')
- (ix) A rear yard setback of twenty feet (20');
- (x) Maximum height of thirty-five feet (35') or two and one-half (2.5) stories;
- (xiii) Maximum gross density of 2.39 dwelling units per acre.

Petitioner is also seeking the following encroachments: (i) Decks may encroach into the first ten feet (10') of the rear yard; and (ii) Eaves may encroach up to one (1) foot into a front, corner side, reverse corner side, interior side, and rear yards.

These lot dimensions, bulk regulations, and encroachments requested for Lincoln Prairie by Del Webb are driven by the current age-restricted residential community market trends with age fifty-five and over homeowners seeking smaller yards with no maintenance and homes with more living space and livability options, but little exterior maintenance.

It has been Petitioner's experience in recent years that in the age-restricted residential market, homebuyers are interested in smaller lots, reducing the homeowners' association fees to perform maintenance and upkeep of the lots. These active 55+ homeowners lead much busier lives and choose to spend time and money on other activities and have little interest in doing yardwork. Further, homeowners' associations do the maintenance on the open areas and green space in the community and seek to keep the costs low to keep association dues reasonable. Age-restricted communities have gained in residential market share as our population ages, and minimum lot sizes have been steadily decreasing as a result of purchaser demand for more options associated with the livability of the home and less yard space. These livability options include sunrooms, smart home upgrades, upgraded flooring, gourmet kitchens and upgraded bathroom options. As a result, Petitioner is seeking the above lot and bulk requirements for Lincoln Prairie by Del Webb.

This Property shall be developed as an age-restricted community, single-family home community in accordance with the Fair Housing Amendments Act of 1988, as amended from time-to-time ("FHAA"), including, but not limited to, the provisions of the "Housing for Older Persons Act of 1995" ("HOPA").

The Property will be governed by Covenants, Conditions and Restrictions that will be recorded against the property prior to the conveyance of the first home in the Community ("CCRs"). The CCRs will provide for the creation of a homeowners' association (the "Association") to administer the requirements of the CCRs. The CCRs shall contain rules and regulations for the occupancy of homes on the Property including a requirement that at all time, at least 80% of the homes within the community shall be occupied by at least one (1) resident who is 55 years of age or older.

This Property shall be developed as a private gated community. The gated nature of the community is not intended for purposes of exclusivity but is specifically intended to create a sense of security for the unique age-restricted population that the project is intended to serve. The street network within the gated community shall be privately owned and maintained by the Association. The street network includes all street lighting, curb and gutter, trails, and sidewalks.

Lincoln Prairie by Del Webb is separated by the rest of the Lincoln Prairie development by gated entrances and by water features. Pulte will be constructing the Scenic, Distinctive and Echelon Series homes in the Lincoln Prairie by Del Webb communities. An eleven (11) acre amenity center will be constructed overlooking the proposed pond, with such features as a pool, tennis courts, bocce ball courts and pickle ball courts. In addition to the amenity center, a number of additional park sites will be interspersed throughout the Lincoln Prairie by Del Webb community, totaling approximately twenty-five (25) acres of park and amenity space, ranging in size from seven-tenths (0.7) acres to eleven (11) acres, with various amenities. In addition to the amenity center, other park sites shall feature open space, benches, trellises, community garden plots, pavilions, picnic tables, barbeque grills, and a one (1) acre dog park. Trails and sidewalks will be provided throughout the community for walkability for the residents of Lincoln Prairie by Del Webb.

Lincoln Prairie by Del Webb's architecture will feature architecture which is consistent with market trends for age-restricted communities, with low maintenance exteriors. Additionally, professional landscaping design and materials will enhance the overall aesthetics of the Property. Landscaping materials will include a mix of parkway trees, decorative trees, shrubs and other landscape materials improving the aesthetics of the Property.

The stormwater management facilities will be designed efficiently to provide sufficient

stormwater storage for Lincoln Prairie by Del Webb. Potable water will be available to the Property in the requisite capacity to serve Lincoln Prairie by Del Webb. Petitioner is looking at working with Fox Metro or providing a temporary lift station to provide sufficient sanitary sewer to service Lincoln Prairie by Del Webb.

Access to Lincoln Prairie by Del Webb will be provided via a gated entrance from a full movement access road off of Eola Road and one off of US Route 30. The access roads will provide one inbound lane and one outbound lane and outbound movements will be under stop-sign control. The streets in Lincoln Prairie by Del Webb will be private streets, maintained by the Association. Sidewalks and trails will be constructed throughout the development consistent with City requirements to encourage walkability and create a connected community.

<u>STANDARDS</u>

- I. The Qualifying Statement shall provide information on how the proposal relates to the following standards:
 - a. The public health, safety, morals, comfort or general welfare.

It is essential to the public health, comfort, safety, convenience and general welfare to provide diverse housing types and additional housing stock to accommodate the needs of Aurora's population and commercial uses to support the residents of the City and surrounding areas. Lincoln Prairie by Del Webb is providing 55+ age-restricted residential uses which will improve the public health, safety, morals, comfort, and general welfare of the City and surrounding areas. Lastly, Lincoln Prairie by Del Webb will improve the vacant Property and create consistency and security by providing age-restricted community. Therefore, Lincoln Prairie by Del Webb, in providing age-restricted residential uses, will not have a negative impact on the public health, safety, morals,

comfort or general welfare.

b. The use and enjoyment of other property already established or permitted in the general area.

The Property is adjacent to the proposed Lincoln Crossing single family residential subdivision, limited industrial uses, estate residential and soccer club to the North, utility and residential uses in Naperville to the East, vacant land with agricultural uses to the South, and vacant land with proposed flex-residential and commercial to the West. The development of Lincoln Prairie by Del Webb as 55+ age-restricted residential uses will not have a negative effect on the use or enjoyment of the other property in the general area. The age-restricted residential area will be adjacent to proposed residential Lincoln Crossing and Flex-Residential parcels, light industrial, utility, agricultural and residential uses in Naperville. In fact, it will have a positive impact by providing security and consistency to those uses in the area. By developing the Property consistent with the Preliminary Plan and Plat for Lincoln Prairie by Del Webb, Petitioner seeks to preserve consistency of the established uses in the neighborhood. Petitioner's development of the Property will remove uncertainty in the real estate marketplace and permit construction of high-quality, detached single family, age-restricted homes by one of the nations' leading and most recognized home builders.

c. Property values within the neighborhood.

Petitioner's development of the Property will not be a detriment to the property values within the neighborhood nor will it alter the essential character of the neighborhood. Rather, Lincoln Prairie by Del Webb will preserve and increase property values by developing a property which has historically been vacant and underutilized. Lincoln Prairie by Del Webb is consistent with the established and proposed residential uses to the North

and East, and development of the Property will eliminate any uncertainty. In addition to removing uncertainty, the construction of new single-family, age-restricted homes will enhance the real estate tax base and will be an overall improvement to the area.

d. The normal and orderly development and improvement of surrounding property for uses established or permitted within their respective existing zoning districts.

Petitioner's proposed plans include development of the Property with single-family, agerestricted residential uses. Petitioner's proposed development builds upon the existing residential character in the area and will promote compatibility between adjacent developments by introducing a complimentary residential development. Lincoln Prairie will encourage the orderly development of the surrounding property by developing a historically vacant parcel with detached age-restricted, single-family homes. The proposed use will spur development of the surrounding property, specifically the property immediately adjacent to the west of the Property once Owner defines its future development plans. Establishment of Lincoln Prairie by Del Webb, among other things, secures quiet residential districts compatible with the surrounding area, and is designed to improve property values in the immediate area.

e. Utilities, access road, drainage and/or other necessary facilities.

City water is available to the Property in the requisite capacity to serve the development. Pulte will construct a Temporary Lift Station to serve the Property if Fox Metro's contemplated regional lift station for the area is not operational at the time Pulte is ready to move forward with Lincoln Prairie by Del Webb. As mentioned above, two gated access points will serve Lincoln Prairie by Del Webb on Eola Road and US Route 30. Sidewalks and trails will be constructed throughout the development consistent with City requirements to encourage walkability and create connected residential communities.

Stormwater management facilities for Lincoln Prairie by Del Webb are designed to provide sufficient storage/drainage to serve the residential community.

f. Ingress and egress as it relates to traffic congestion in the public streets

Ingress and egress shall be provided to Lincoln Prairie by Del Webb by gated access roads via Eola Road and US Route 30. All roadways have been designed consistent with Aurora's Subdivision Control Ordinance and City Code. KLOA performed a traffic study which concluded that traffic that will be generated by Lincoln Prairie by Del Webb can be accommodated by the area roadway system and that the proposed access system will be adequate and efficient in serving the proposed traffic created by Lincoln Prairie by Del Webb.

g. The applicable regulations of the zoning district in which the subject property is proposed to be or is located.

The Property is currently zoned PDD in the City with industrial, commercial, and multifamily uses. The property has not developed under this zoning classification. Petitioner is proposing zoning of PDD with residential with supporting commercial uses for Lincoln Prairie. Petitioner's proposed plans herein will comply with the regulations of the PDD sought herein. The regulations and bulk requirements sought are provided above for Lincoln Prairie by Del Webb.

WHEREFORE, by reason of the foregoing, the undersigned Petitioner requests approval of a Preliminary Plan and Plat for Lincoln Prairie by Del Webb.

[Signature to follow on the next page]

RESPECTFULLY SUBMITTED this 22nd day of January, 2021

PETITIONER:

PULTE HOME COMPANY, LLC A Michigan limited liability company

Rosanova & Whitaker, Ltd. Attorney for the Petitioner

EXHIBIT A LEGAL DESCRIPTION

THAT PART OF SECTION 18 AND SECTION 17, TOWNSHIP 37 NORTH, RANGE 9 EAST OF THE THIRD PRINCIPAL MERIDIAN, CITY OF AURORA, COUNTY OF WILL, STATE OF ILLINOIS, BEING MORE PARTICULARLY DESCRIBED AS FOLLOWS:

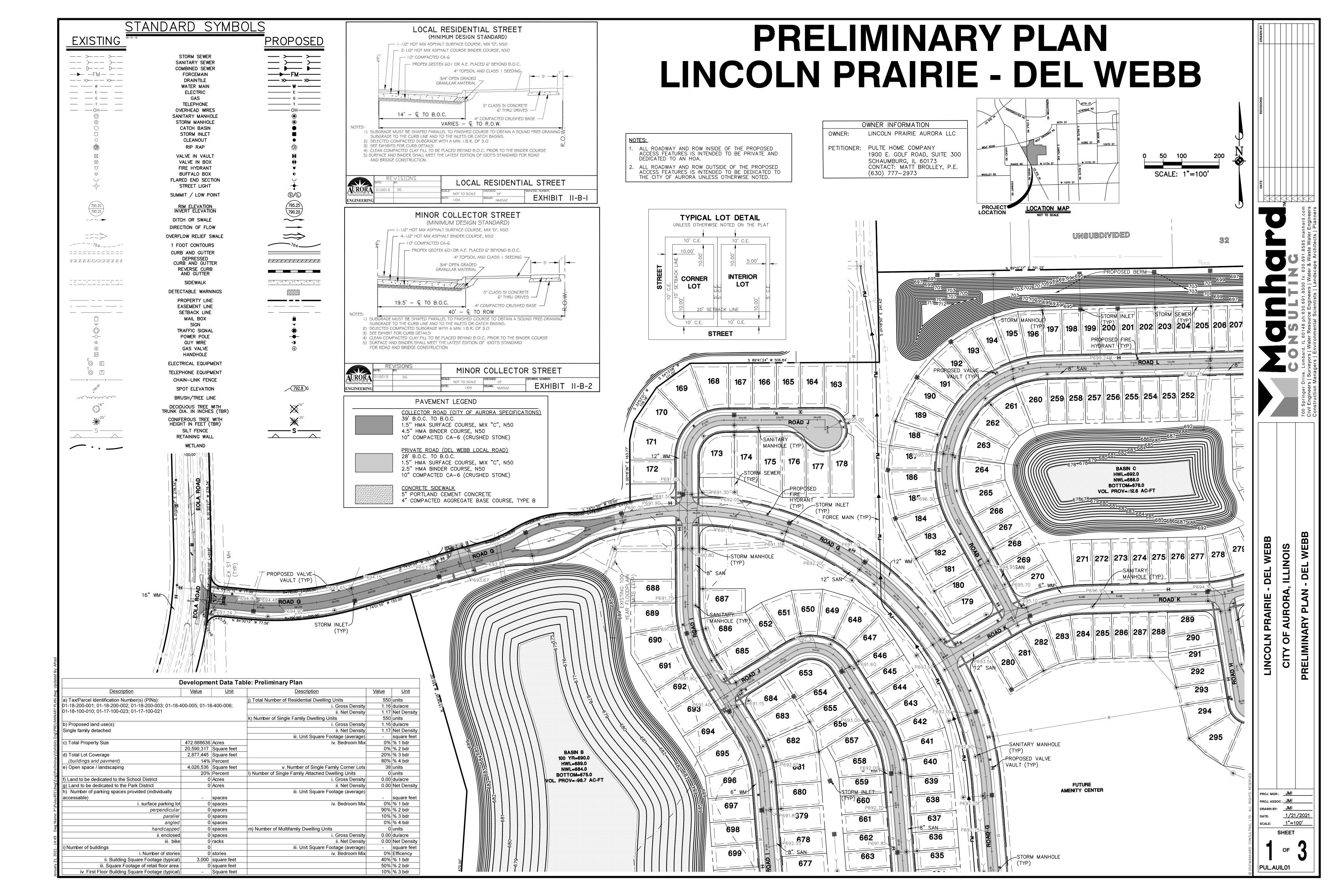
BEGINNING AT THE NORTHWEST CORNER OF THE NORTHWEST OUARTER OF SAID SECTION 17; THENCE NORTH 88 DEGREES 38 MINUTES 25 SECONDS EAST, ALONG THE NORTH LINE OF SAID NORTHWEST QUARTER, A DISTANCE OF 1337.55 FEET TO A LINE BEING 1040.73 FEET WEST OF AND PARALLEL WITH THE WEST LINE OF LAND CONVEYED TO COMMONWEALTH EDISON COMPANY BY WARRANTY DEED RECORDED MAY 24, 1926, AS DOCUMENT 394069; THENCE SOUTH 01 DEGREES 29 MINUTES 20 SECONDS EAST, ALONG SAID PARALLEL LINE, A DISTANCE OF 300.00 FEET TO A LINE BEING 300.00 FEET SOUTH OF AND PARALLEL WITH THE NORTH LINE OF SAID NORTHWEST QUARTER; THENCE NORTH 88 DEGREES 38 MINUTES 25 SECONDS EAST, ALONG SAID PARALLEL LINE, A DISTANCE OF 1040.73 FEET TO THE WEST LINE OF SAID LAND CONVEYED TO COMMONWEALTH EDISON COMPANY: THENCE SOUTH 01 DEGREES 29 MINUTES 20 SECONDS EAST, ALONG SAID WEST LINE, A DISTANCE OF 2347.26 FEET TO THE SOUTH LINE OF SAID NORTHWEST QUARTER; THENCE SOUTH 88 DEGREES 37 MINUTES 27 SECONDS WEST, ALONG SAID SOUTH LINE, A DISTANCE OF 2390.36 FEET TO THE SOUTHWEST CORNER OF SAID NORTHWEST QUARTER; THENCE SOUTH 01 DEGREES 20 MINUTES 40 SECONDS EAST, ALONG THE EAST LINE OF THE SOUTHEAST OUARTER OF SAID SECTION 18, A DISTANCE OF 1181.96 FEET: THENCE SOUTH 88 DEGREES 39 MINUTES 20 SECONDS WEST, A DISTANCE OF 885.00 FEET; THENCE NORTH 26 DEGREES 45 MINUTES 46 SECONDS WEST, A DISTANCE OF 1205.25 FEET TO A POINT ON A NON-TANGENT CURVE: THENCE SOUTHWESTERLY, ALONG A CURVE, CONCAVE TO THE SOUTHEAST, HAVING A RADIUS OF 760.00 FEET, AN ARC DISTANCE OF 60.00 FEET, A CHORD BEARING SOUTH 39 DEGREES 03 MINUTES 30 SECONDS WEST, AND A CHORD DISTANCE OF 59.98 FEET TO A POINT OF TANGENCY; THENCE SOUTH 36 DEGREES 47 MINUTES 48 SECONDS WEST, A DISTANCE OF 348.55 FEET TO A POINT OF CURVATURE; THENCE SOUTHWESTERLY, ALONG A CURVE, CONCAVE TO THE NORTHWEST, HAVING A RADIUS OF 840.00 FEET, AN ARC DISTANCE OF 376.59 FEET, A CHORD BEARING SOUTH 49 DEGREES 38 MINUTES 24 SECONDS WEST, AND A CHORD DISTANCE OF 373.44 FEET TO A POINT OF TANGENCY; THENCE SOUTH 62 DEGREES 29 MINUTES 00 SECONDS WEST, A DISTANCE OF 645.34 FEET TO A POINT OF CURVATURE; THENCE SOUTHERLY, ALONG A CURVE, CONCAVE TO THE EAST, HAVING A RADIUS OF 30.00 FEET, AN ARC DISTANCE OF 47.12 FEET, A CHORD BEARING SOUTH 17 DEGREES 29 MINUTES 00 SECONDS WEST, AND A CHORD DISTANCE OF 42.43 FEET TO A POINT OF TANGENCY, SAID POINT BEING ON A LINE PARALLEL WITH AND 30.00 FEET NORTHEAST OF THE EASTERLY RIGHT OF WAY LINE OF U.S. HIGHWAY 30 PER DOCUMENT 355964; THENCE SOUTH 27 DEGREES 31 MINUTES 00 SECONDS EAST, ALONG SAID PARALLEL LINE, A DISTANCE OF 993.00 FEET; THENCE SOUTH 62 DEGREES 28 MINUTES 39 SECONDS WEST, A DISTANCE OF 30.00 FEET, TO A POINT ON SAID EASTERLY RIGHT OF WAY LINE; THENCE NORTH 27 DEGREES 31 MINUTES 00 SECONDS WEST, ALONG SAID EASTERLY RIGHT OF WAY LINE, A DISTANCE OF 2525.00 FEET; THENCE NORTH 62 DEGREES 30 MINUTES 10 SECONDS EAST, A DISTANCE OF 30.00 FEET TO A POINT ON A LINE BEING PARALLEL WITH AND 30.00 FEET NORTHEAST OF SAID EASTERLY RIGHT OF WAY LINE; THENCE SOUTH 27 DEGREES 31 MINUTES 00 SECONDS EAST, ALONG SAID PARALLEL LINE, A DISTANCE OF 1391.98 FEET TO A POINT OF CURVATURE: THENCE EASTERLY, ALONG A CURVE, CONCAVE TO THE NORTH, HAVING A RADIUS OF 30.00 FEET, AN ARC DISTANCE OF 47.12 FEET, A CHORD BEARING SOUTH 72 DEGREES 31 MINUTES 00 SECONDS EAST, AND A CHORD DISTANCE OF 42.43 FEET TO A POINT OF TANGENCY; THENCE NORTH 62 DEGREES 29 MINUTES 00 SECONDS EAST, A DISTANCE OF 645.34 FEET TO A POINT OF CURVATURE; THENCE NORTHEASTERLY, ALONG A CURVE, CONCAVE TO THE NORTHWEST, HAVING A RADIUS OF 760.00 FEET, AN ARC DISTANCE OF 340.72 FEET, A CHORD BEARING NORTH 49 DEGREES 38 MINUTES 24 SECONDS EAST, AND A CHORD DISTANCE OF 337.88 FEET TO A POINT OF TANGENCY; THENCE NORTH 36 DEGREES 47 MINUTES 48 SECONDS EAST, A DISTANCE OF 397.86 FEET TO A POINT OF CURVATURE: THENCE NORTHEASTERLY, ALONG A CURVE, CONCAVE TO THE SOUTHEAST, HAVING A RADIUS OF 840.00 FEET, AN ARC DISTANCE OF 21.16 FEET, A CHORD BEARING NORTH 37 DEGREES 31 MINUTES 06 SECONDS EAST, AND A CHORD DISTANCE OF 21.16 FEET TO A POINT OF NON-TANGENCY; THENCE NORTH 27 DEGREES 23 MINUTES 02 SECONDS WEST, A DISTANCE OF 590.00 FEET; THENCE NORTH 50 DEGREES 12 MINUTES 39 SECONDS WEST, A DISTANCE OF 257.50 FEET; THENCE NORTH 17 DEGREES 53 MINUTES 12 SECONDS WEST, A DISTANCE OF 165.00 FEET; THENCE NORTH 03 DEGREES 52 MINUTES 30 SECONDS EAST, A DISTANCE OF 470.00 FEET; THENCE NORTH 15 DEGREES 58 MINUTES 05 SECONDS WEST, A DISTANCE OF 550.00 FEET; THENCE SOUTH 74 DEGREES 01 MINUTES 55 SECONDS WEST, A DISTANCE OF 150.00 FEET TO A POINT OF CURVATURE; THENCE WESTERLY, ALONG A CURVE, CONCAVE TO THE NORTH, HAVING A RADIUS OF 790.00 FEET, AN ARC DISTANCE OF 295.96 FEET, A CHORD BEARING SOUTH 84 DEGREES 45 MINUTES 51 SECONDS WEST, AND A CHORD DISTANCE OF 294.23 FEET TO A POINT OF TANGENCY; THENCE NORTH 84 DEGREES 30 MINUTES 12 SECONDS WEST 77.56 FEET TO A POINT OF CURVATURE; THENCE SOUTHWESTERLY, ALONG A CURVE, CONCAVE TO THE SOUTHEAST, HAVING A RADIUS OF 30.00 FEET, AN ARC DISTANCE OF 45.25 FEET, A CHORD BEARING SOUTH 52 DEGREES 17 MINUTES 18 SECONDS WEST, AND A CHORD DISTANCE OF 41.08 FEET TO A POINT ON THE EAST RIGHT OF WAY LINE OF EOLA ROAD PER DOCUMENT R2020116928; THENCE NORTHERLY, ALONG SAID EAST RIGHT OF WAY LINE, BEING A CURVE, CONCAVE TO THE WEST, HAVING A RADIUS OF 1090.00 FEET, AN ARC DISTANCE OF 136.34 FEET, A CHORD BEARING NORTH 05 DEGREES 29 MINUTES 48 SECONDS EAST, AND A CHORD DISTANCE OF 136.25 FEET; THENCE SOUTHEASTERLY, ALONG A CURVE, CONCAVE TO THE NORTHEAST, HAVING A RADIUS OF 30.00 FEET, AN ARC DISTANCE OF 45.25 FEET, A CHORD BEARING SOUTH 41 DEGREES 17 MINUTES 42 SECONDS EAST, AND A CHORD DISTANCE OF 41.08 FEET TO A POINT OF TANGENCY; THENCE SOUTH 84 DEGREES 30 MINUTES 12 SECONDS EAST 77.56 FEET TO A POINT OF CURVATURE; THENCE EASTERLY, ALONG A CURVE, CONCAVE TO THE NORTH, HAVING A RADIUS OF 710.00 FEET, AN ARC DISTANCE OF 265.99 FEET, A CHORD BEARING NORTH 84 DEGREES 45 MINUTES 51 SECONDS EAST, AND A CHORD DISTANCE OF 264.44 FEET TO A POINT OF TANGENCY; THENCE NORTH 74 DEGREES 01 MINUTES 55 SECONDS EAST 384.75 FEET TO A POINT OF CURVATURE; THENCE NORTHEASTERLY, ALONG A CURVE, CONCAVE TO THE NORTHWEST, HAVING A RADIUS OF 280.00 FEET, AN ARC DISTANCE OF 78.05 FEET, A CHORD BEARING NORTH 66 DEGREES 02 MINUTES 48 SECONDS EAST, AND A CHORD DISTANCE OF 77.79 FEET TO A POINT OF REVERSE CURVATURE; THENCE EASTERLY, ALONG A CURVE, CONCAVE TO THE SOUTH, HAVING A RADIUS OF 290.00 FEET, AN ARC DISTANCE OF 161.67 FEET, A CHORD BEARING NORTH 74 DEGREES 01 MINUTES 55 SECONDS EAST, AND A CHORD DISTANCE OF 159.58 FEET TO A POINT OF REVERSE CURVATURE; THENCE EASTERLY, ALONG A CURVE, CONCAVE TO THE NORTH, HAVING A RADIUS OF 280.00 FEET, AN ARC DISTANCE OF 78.05 FEET, A CHORD BEARING NORTH 82 DEGREES 01 MINUTES 02 SECONDS EAST, AND A CHORD DISTANCE OF 77.79 FEET TO A POINT OF TANGENCY; THENCE NORTH 74 DEGREES 01 MINUTES 55 SECONDS EAST 10.00 FEET TO A POINT OF CURVATURE; THENCE EASTERLY, ALONG A CURVE, CONCAVE TO THE SOUTH, HAVING A RADIUS OF 840.00 FEET, AN ARC DISTANCE OF 75.70 FEET, A CHORD BEARING NORTH 76 DEGREES 36 MINUTES 49 SECONDS EAST, AND A CHORD DISTANCE OF 75.68 FEET TO A POINT OF NON-TANGENCY; THENCE NORTH 00 DEGREES 18 MINUTES 36 SECONDS WEST, A DISTANCE OF 45.77 FEET; THENCE NORTH 00 DEGREES 18 MINUTES 36 SECONDS WEST, A DISTANCE OF 118.00 FEET; THENCE NORTH 12 DEGREES 24 MINUTES 37 SECONDS EAST, A DISTANCE OF 50.92 FEET; THENCE NORTH 33 DEGREES 53 MINUTES 01 SECONDS EAST, A DISTANCE OF 109.18 FEET; THENCE NORTH 54 DEGREES 13 MINUTES 08 SECONDS EAST, A DISTANCE OF 111.00 FEET; THENCE NORTH 89 DEGREES 41 MINUTES 24 SECONDS EAST, A DISTANCE OF 506.84 FEET; THENCE NORTH 01 DEGREES 18 MINUTES 50 SECONDS WEST, A DISTANCE OF 241.43 FEET, TO A POINT ON THE NORTH LINE OF THE NORTHEAST QUARTER OF SAID SECTION 18; THENCE NORTH 89 DEGREES 10 MINUTES 37 SECONDS EAST, ALONG SAID NORTH LINE, A DISTANCE OF 791.25 FEET TO THE POINT OF BEGINNING.

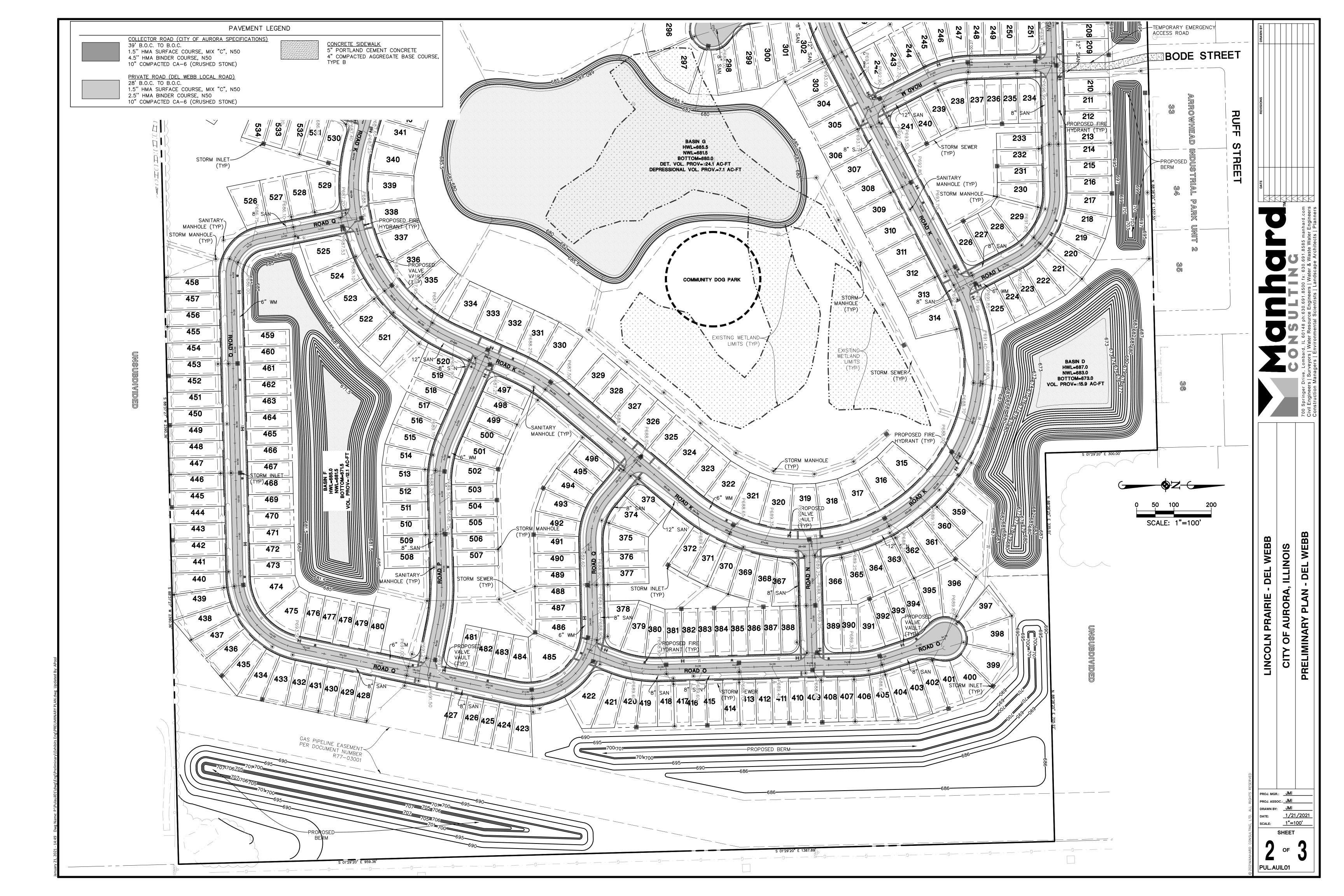
CONTAINING 12,134,710 SQUARE FEET (278.575 ACRES), MORE OR LESS

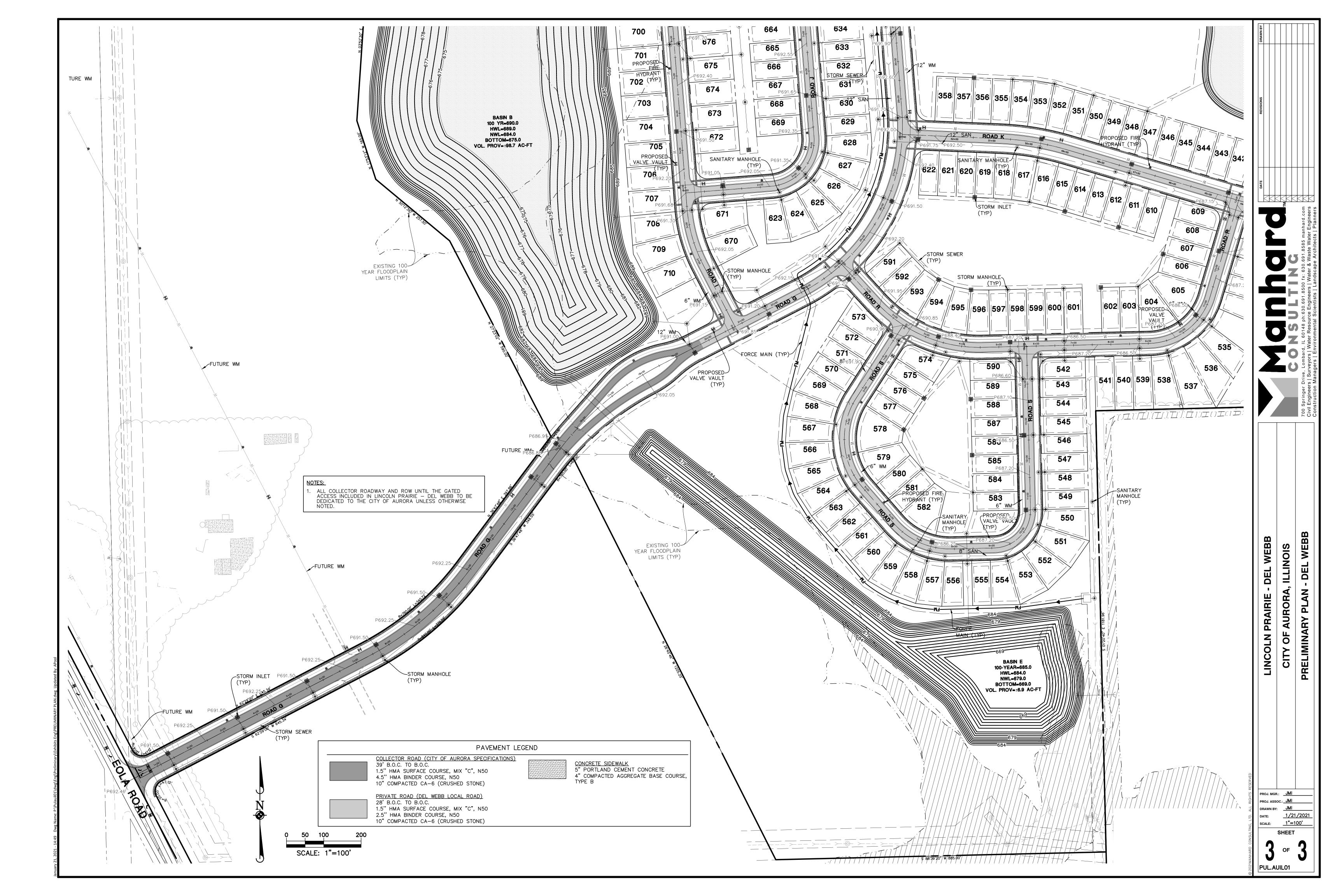
PINS: 01-18-200-001; 01-18-200-002; 01-18-200-003; 01-18-400-006; 01-18-400-008; 01-17-100-021; 01-17-100-023

COMMONLY KNOWN AS: South of Wolf's Crossing, East of Eola Road and US Route 30, North of 111th Street

EXHIBIT B LINCOLN PRAIRIE BY DEL WEBB PRELIMINARY PLAN AND PLAT







PRELIMINARY PLAT

OF

LINCOLN PRAIRIE BY DEL WEBB

BEING A SUBDIVISION OF THAT PART OF SECTION 17 AND 18, TOWNSHIP 37 NORTH, RANGE 9, EAST OF THE THIRD PRINCIPAL MERIDIAN, IN WILL COUNTY, ILLINOIS.



CURVE TABLE				
CURVE	RADIUS	LENGTH	CHORD BEARING	CHORD
C1	760.00'	60.00'	S39°03'30"W	59.98'
C2	840.00'	376.59'	S49°38'24"W	373.44'
С3	30.00'	47.12'	S17°29'00"W	42.43'
C4	30.00'	47.12'	S72°31'00"E	42.43'
C5	760.00'	340.72	N49°38'24"E	337.88'
C6	840.00'	21.16'	N37°31'06"E	21.16'
C7	790.00'	295.96'	S84°45'51"W	294.23
C8	30.00'	45.25'	S52°17'18"W	41.08'
С9	1090.00'	136.34'	N05°29'48"E	136.25
C10	30.00'	45.25'	S41°17'42"E	41.08'
C11	710.00'	265.99'	N84°45'51"E	264.44
C12	280.00'	78.05'	N66°02'48"E	77.79'
C13	290.00'	161.67'	N74°01'55"E	159.58'
C14	280.00'	78.05'	N82°01'02"E	77.79'
C15	840.00'	75.70'	N76°36'49"E	75.68'

BUILDING SETBACKS

FRONT YARDS: 20' MINIMUM

SIDE YARD: 5' EACH SIDE MINIMUM

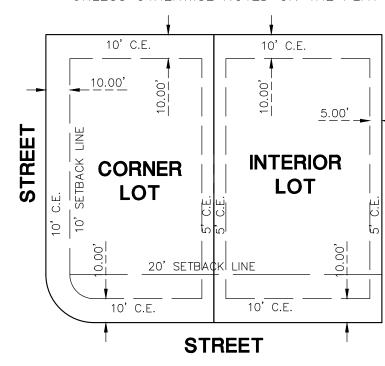
REAR YARD: 20' MINIMUM

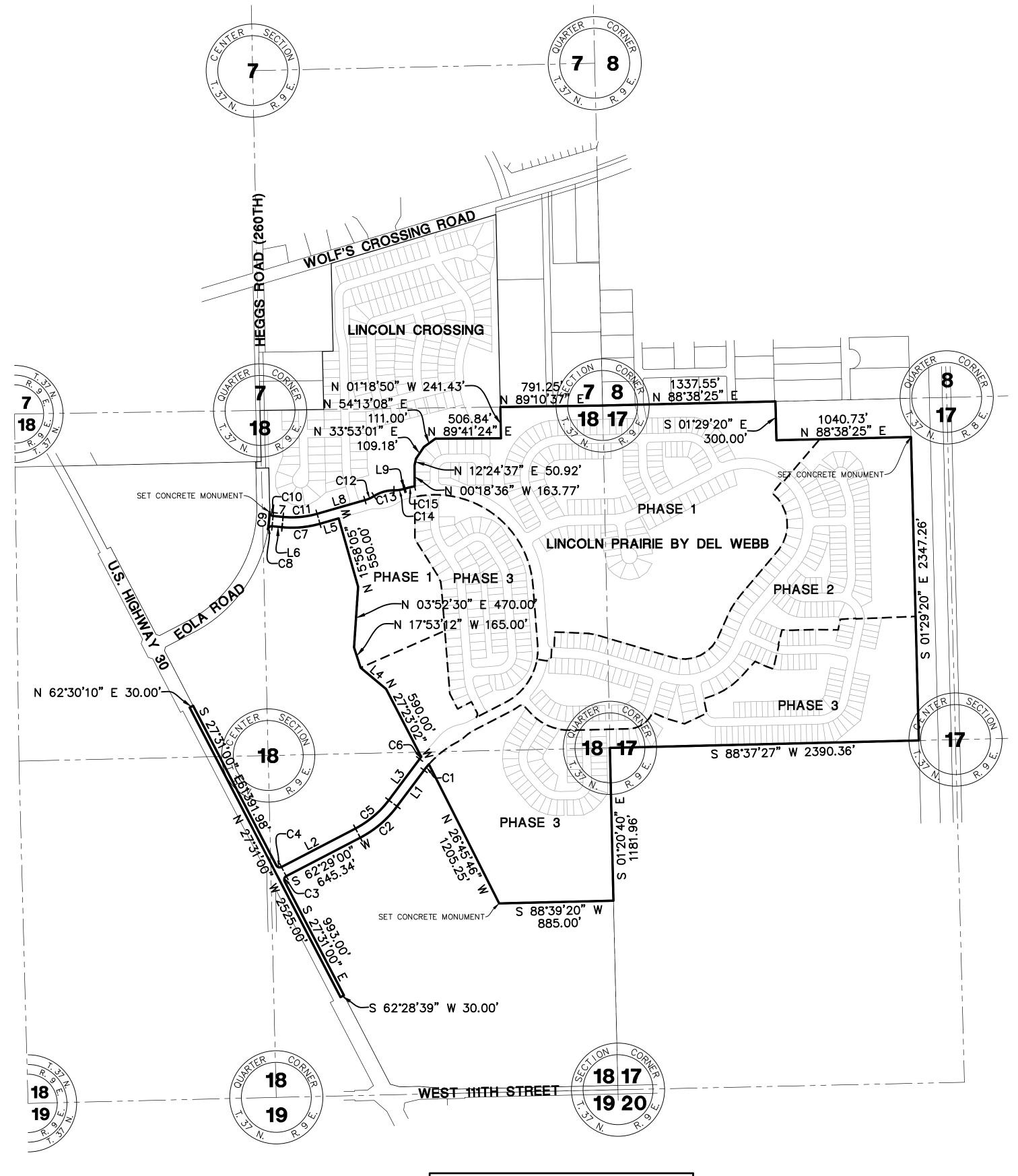
CORNER SIDE YARD: 10' MINIMUM

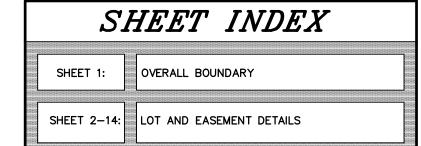
REVERSE CORNER SIDE YARD: 10' MINIMUM

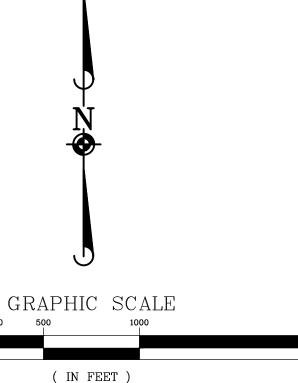
TYPICAL LOT DETAIL

UNLESS OTHERWISE NOTED ON THE PLAT









BASIS OF BEARINGS

1 inch = 500 ft.

CITY RESOLUTION: _____ PASSED ON: _____

COORDINATES AND BEARINGS ARE BASED UPON THE ILLINOIS STATE PLANE COORDINATE SYSTEM, EAST ZONE (NAD 83), ADJUSTED TO GROUND VALUES, AS ESTABLISHED BY A REAL—TIME KINEMATIC (RTK) GLOBAL NAVIGATION SATELLITE SYSTEM (GNSS) UTILIZING THE TRIMBLE VRS NOW NETWORK.

ABBREVIATIONS

C.E. = CITY EASEMENT

OWNER

LINCOLN PRAIRIE AURORA LLC ATTN: JAMES HAMMAN, MANAGER 6275 STATE ROUTE 71 OSWEGO, IL 60543

DEVELOPER

PULTE HOME COMPANY, LLC 1900 EAST GOLF ROAD, SUITE 300 SCHAUMBURG, ILLINOIS 60173

PROPERTY AREA

LOT AREA = 3,719,664 SQ. FT. (85.393 ACRES)
OUTLOT AREA = 6,461,578 SQ. FT. (148.337 ACRES)
RIGHT OF WAY AREA = 1,953,468 SQ. FT. (44.845 ACRES)
TOTAL DEL WEBB AREA = 12,134,710 SQ. FT. (278.575 ACRES)

LOT TYPES

SCENIC LOTS (44'X120') = 206-251, 289-291, 375-520

DISTINCTIVE LOTS (50'X120') = 179-205, 252-288, 292-295, 299-302, 342-374, 530-669

ECHELON LOTS (62'X120') = 163-178, 296-298, 303-341, 521-529, 670-710

Development Data Table: Preliminary Plat		
<u>Description</u>	<u>Value</u>	<u>Unit</u>
a) Tax/Parcel Identification Number(s) (PINs):		
01-18-200-001, 01-18-200-002, 01-18-200-003		
01-18-400-005, 01-18-400-006, 01-18-100-010		
01-17-100-021, 01-17-100-023		
b) Subdivided Area	278.575	Acres
	12,134,710	Square Feet
c) Proposed New Right-of-way	44.845	Acres
	1,953,468	Square Feet
	25,651	Linear Feet of Centerline
d) Proposed New Easements	111.495	Acres
	4,856,706	Square Feet

arlook Point, Suite 290, Lincolnshine, IL 60069 ph:847.634.5550 fx:847.634.0095 manhand.com

AURORA, ILLINOIS ELIMINARY PLAT OF SUBDIVIS

DEL

PROJ. MGR.: JID

PROJ. ASSOC.: PGA

DRAWN BY: PGA

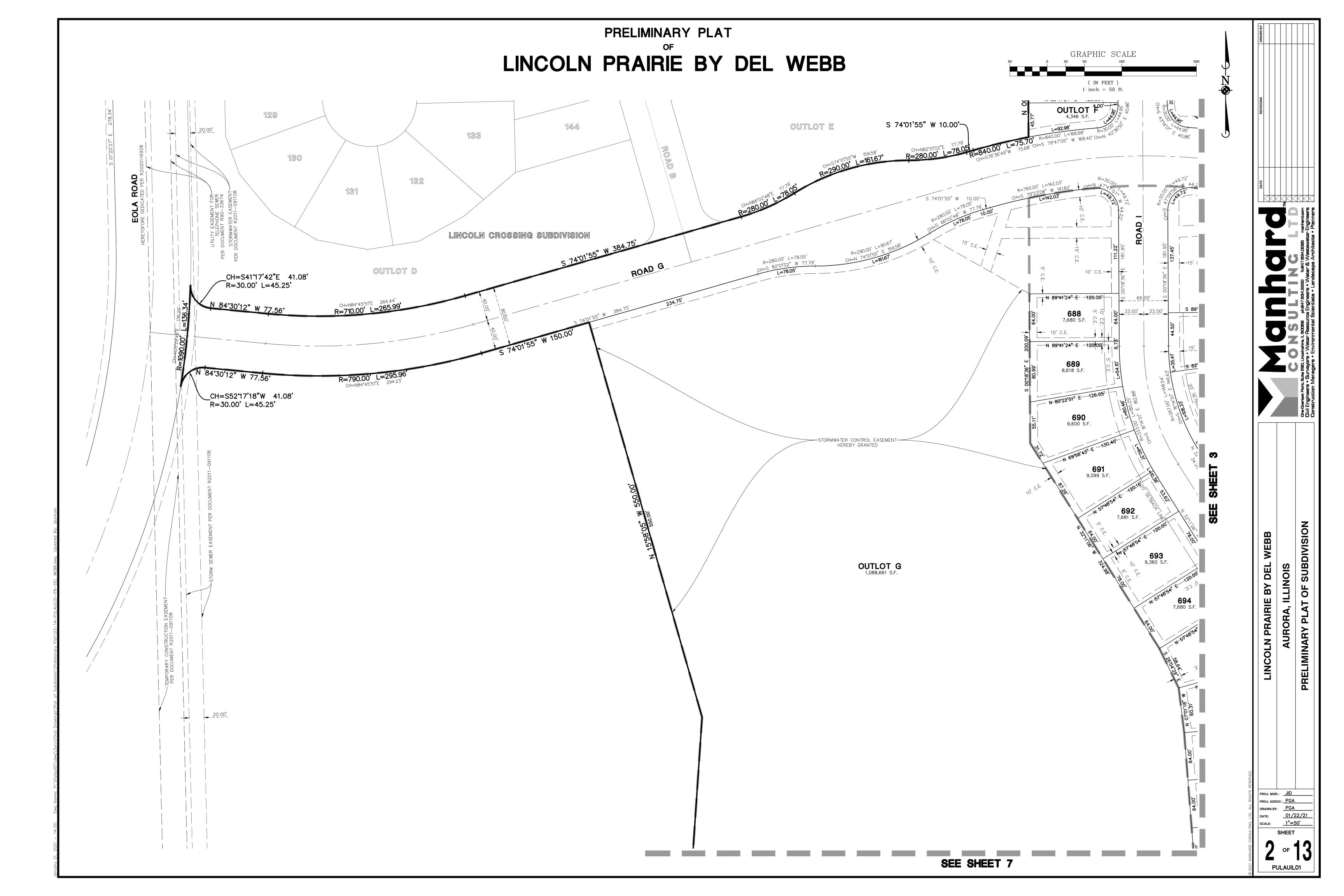
DATE: 01/22/21

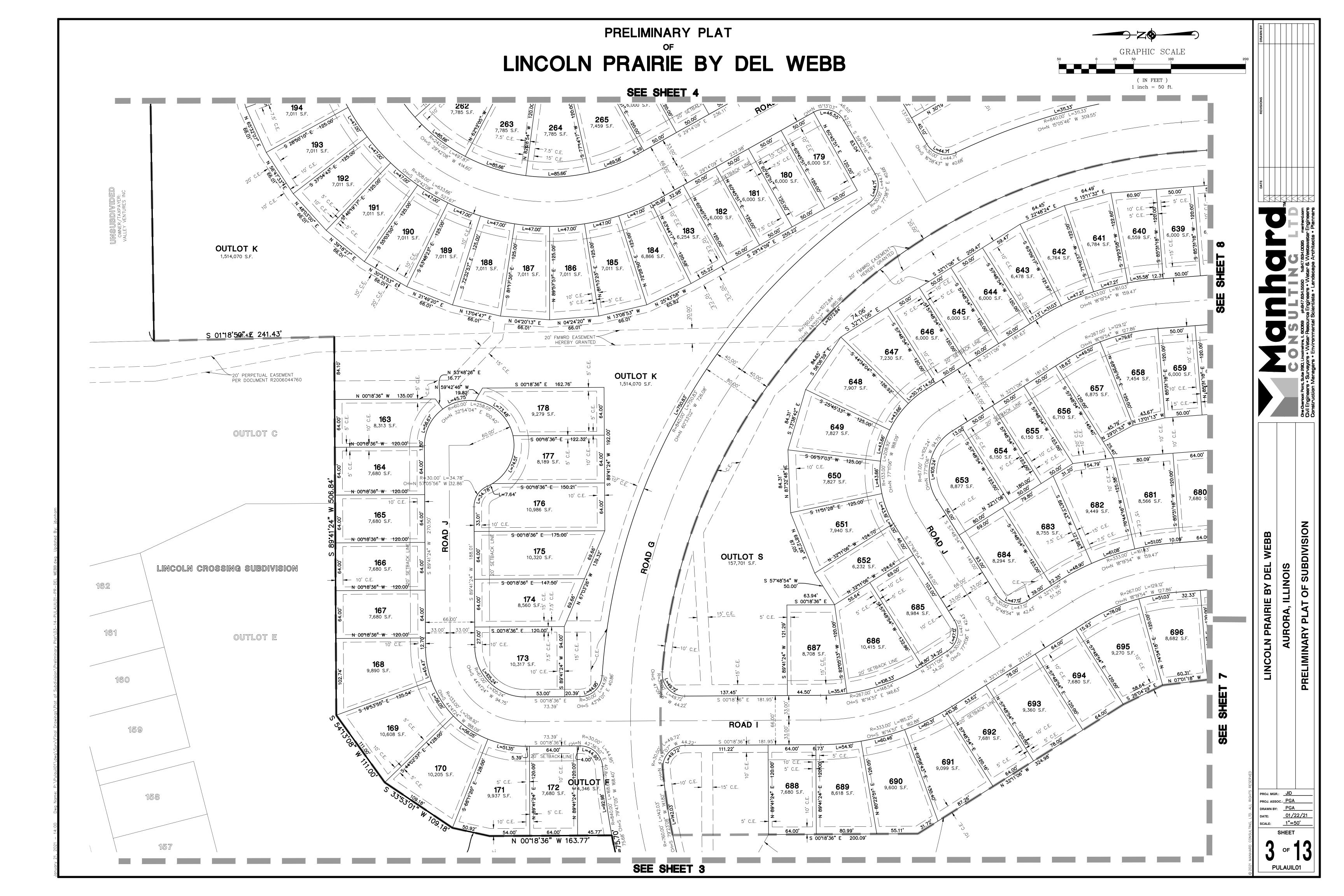
SCALE: 1"=500'

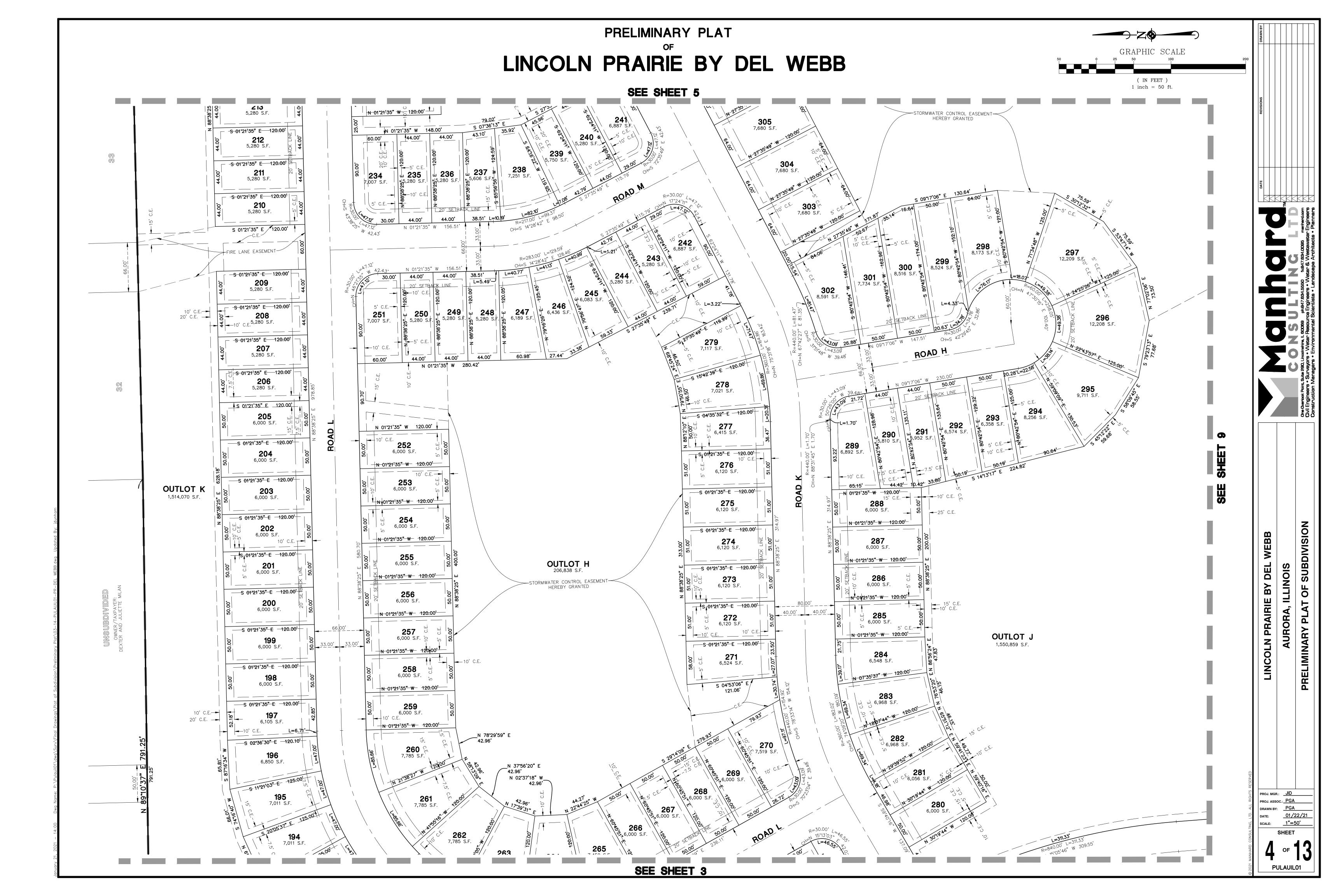
SHEET

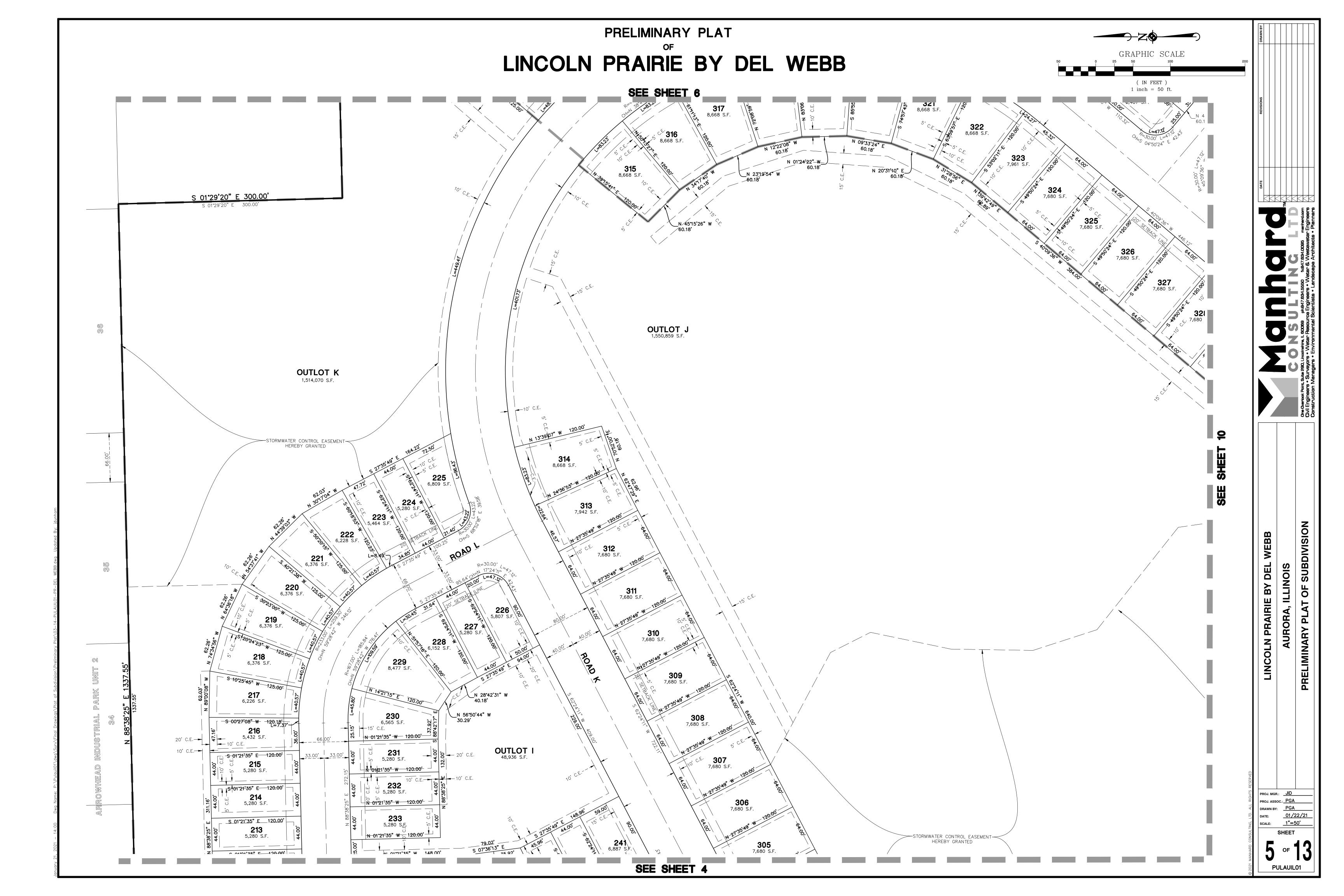
OF 13

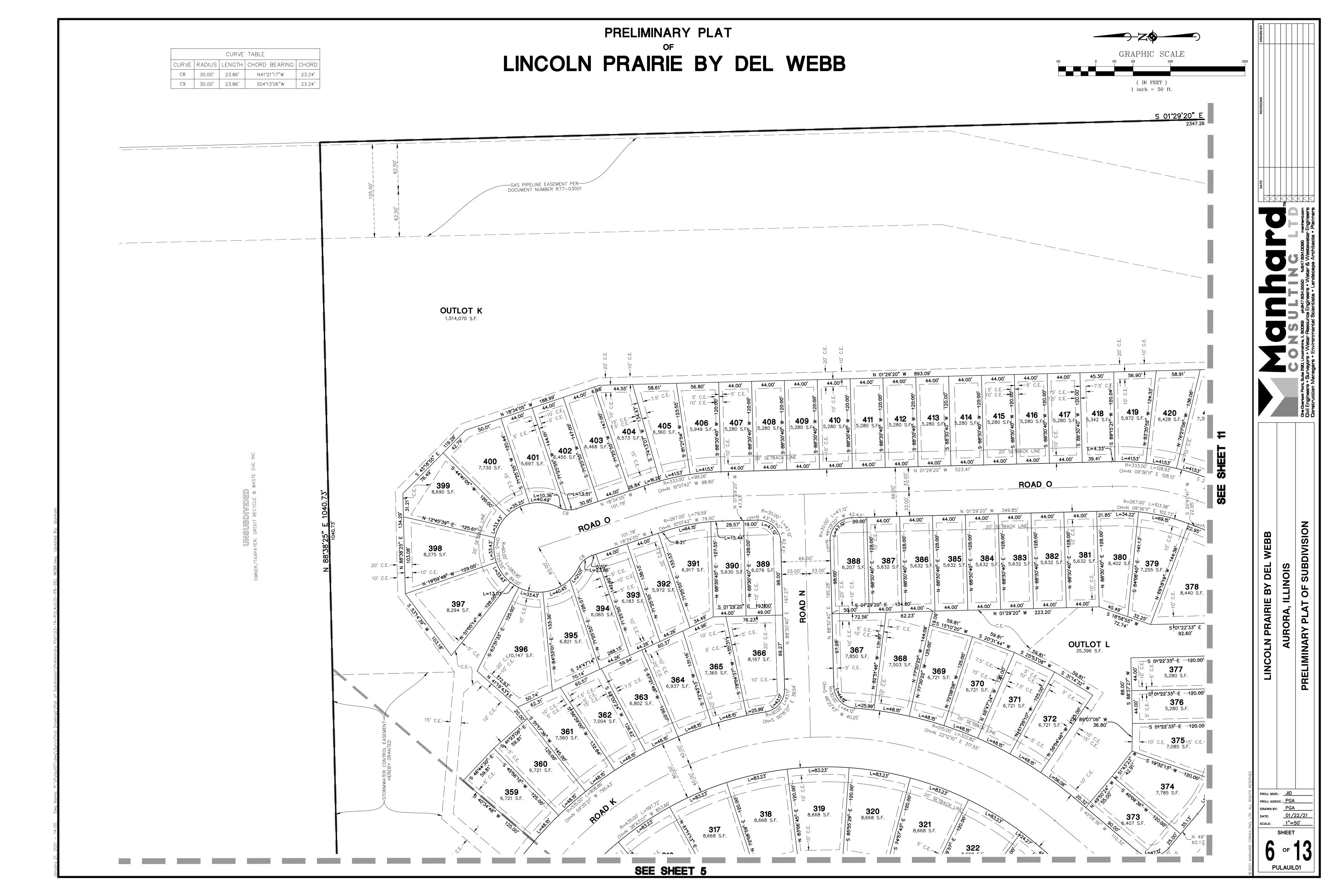
PULAUIL01

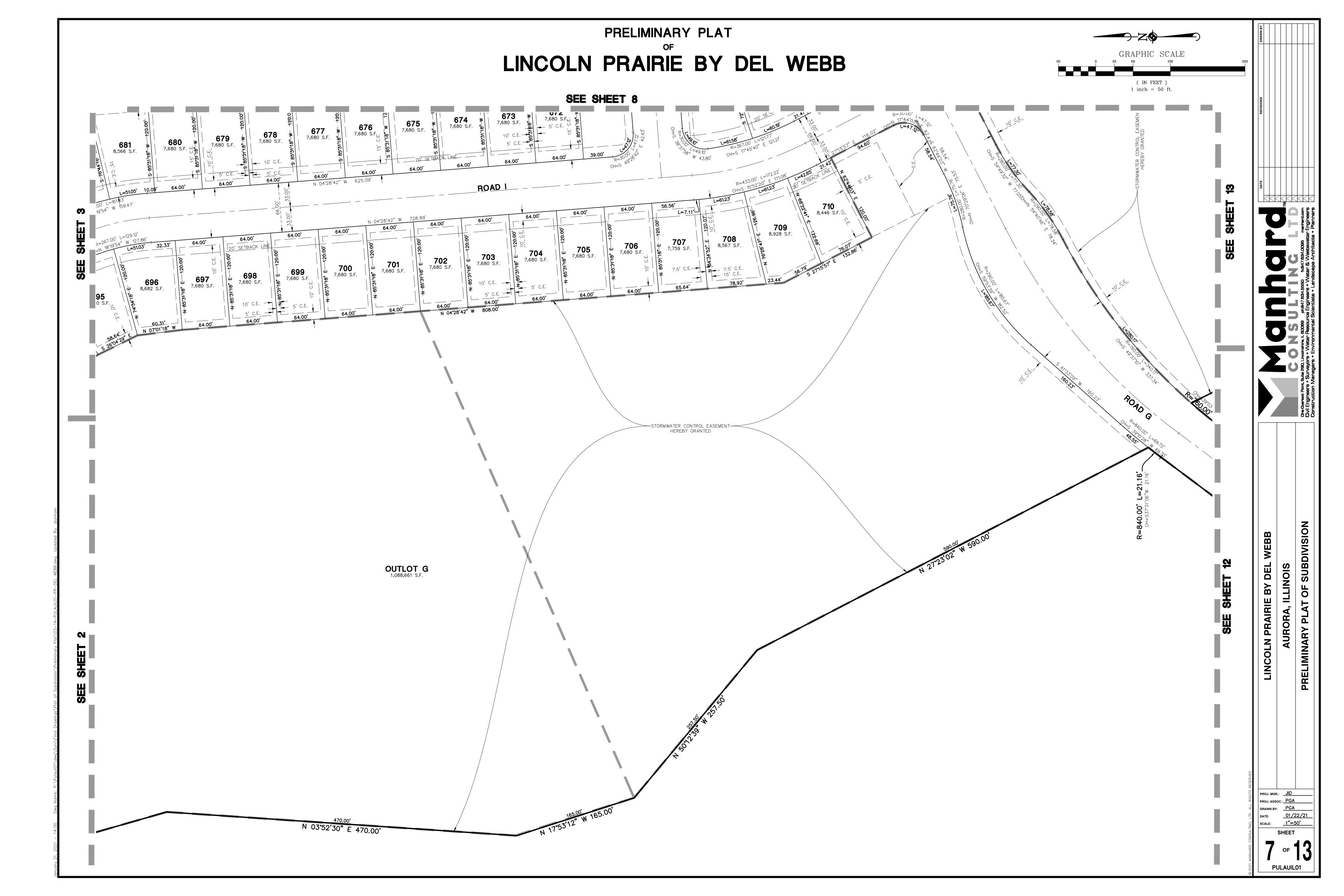


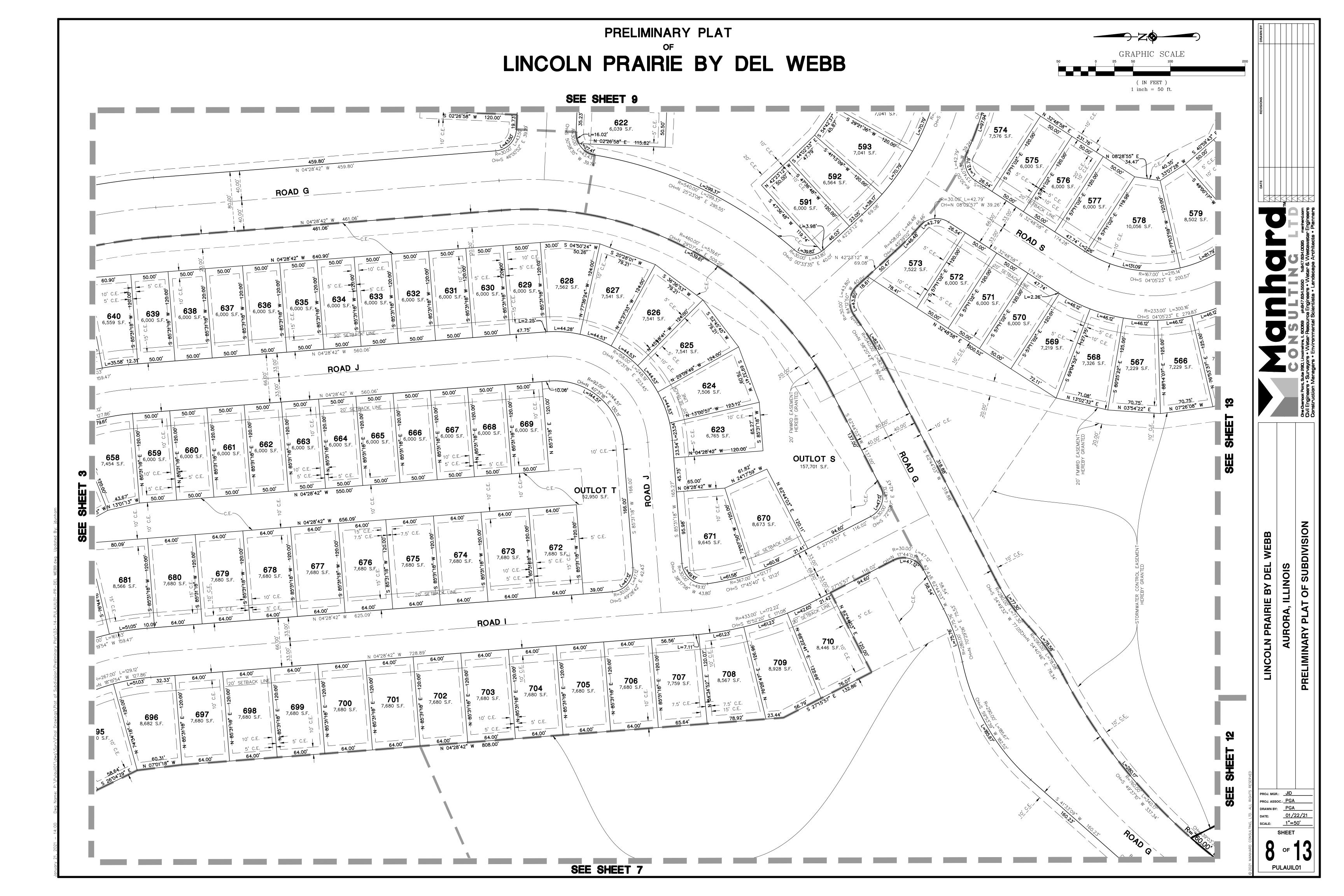


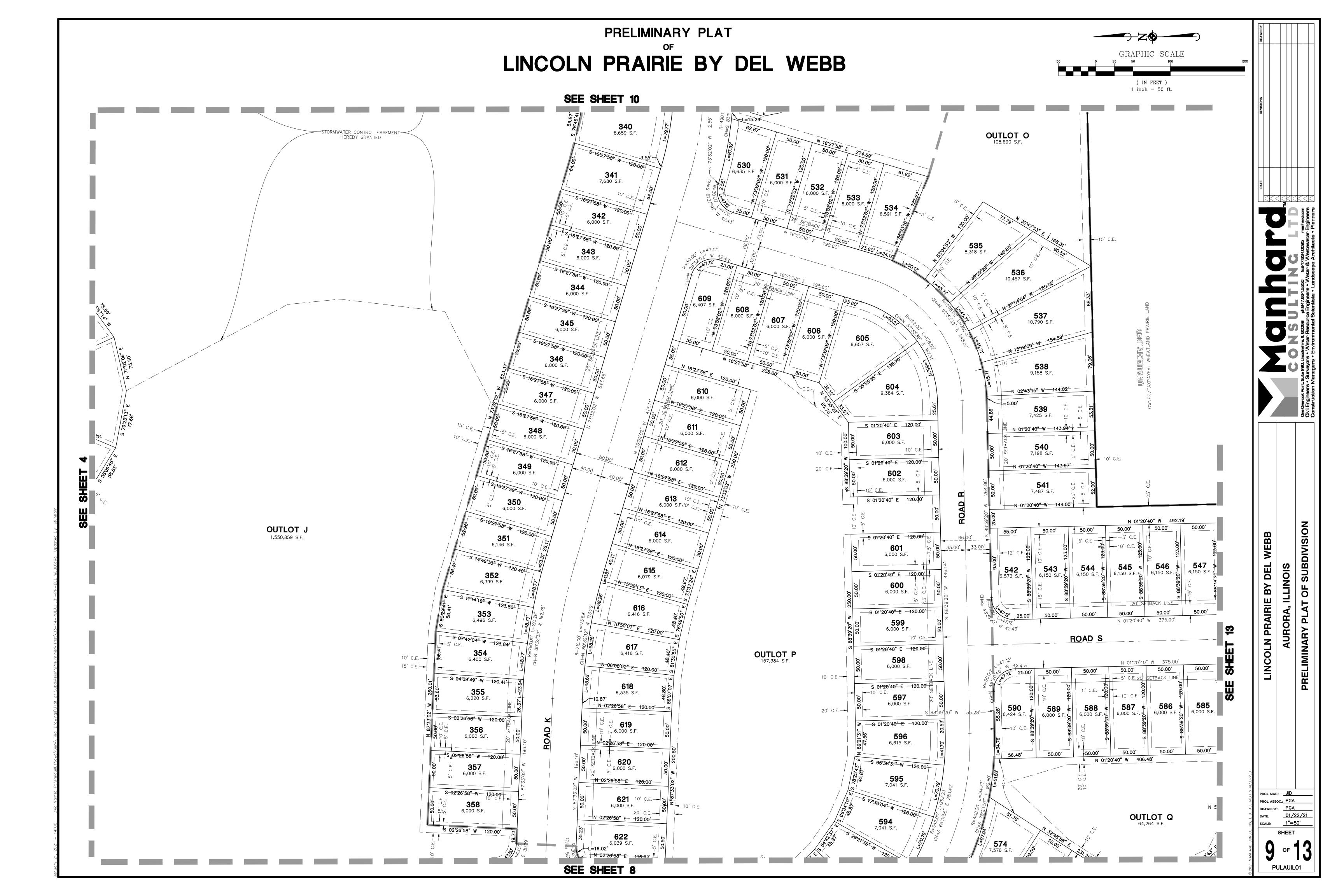


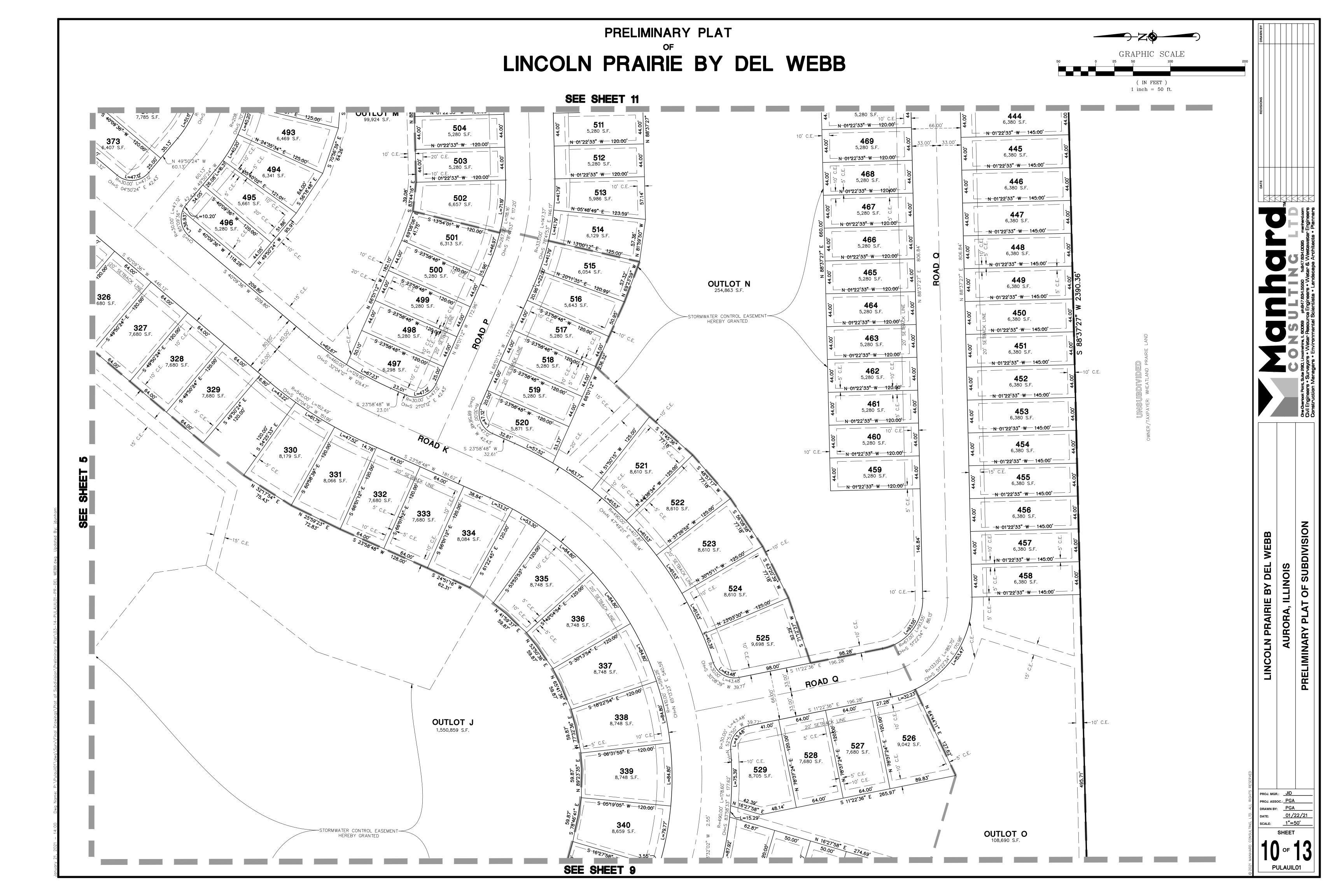


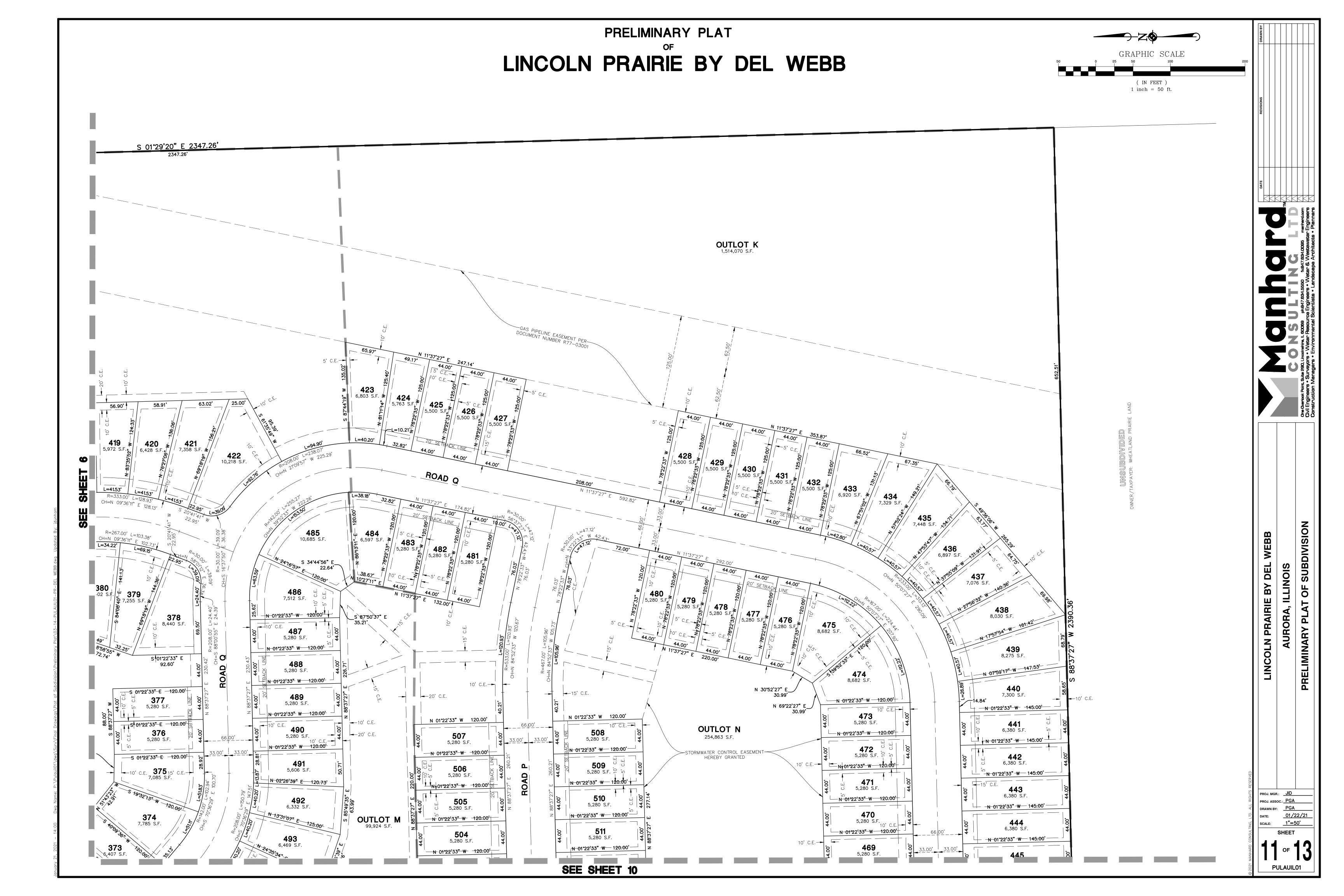


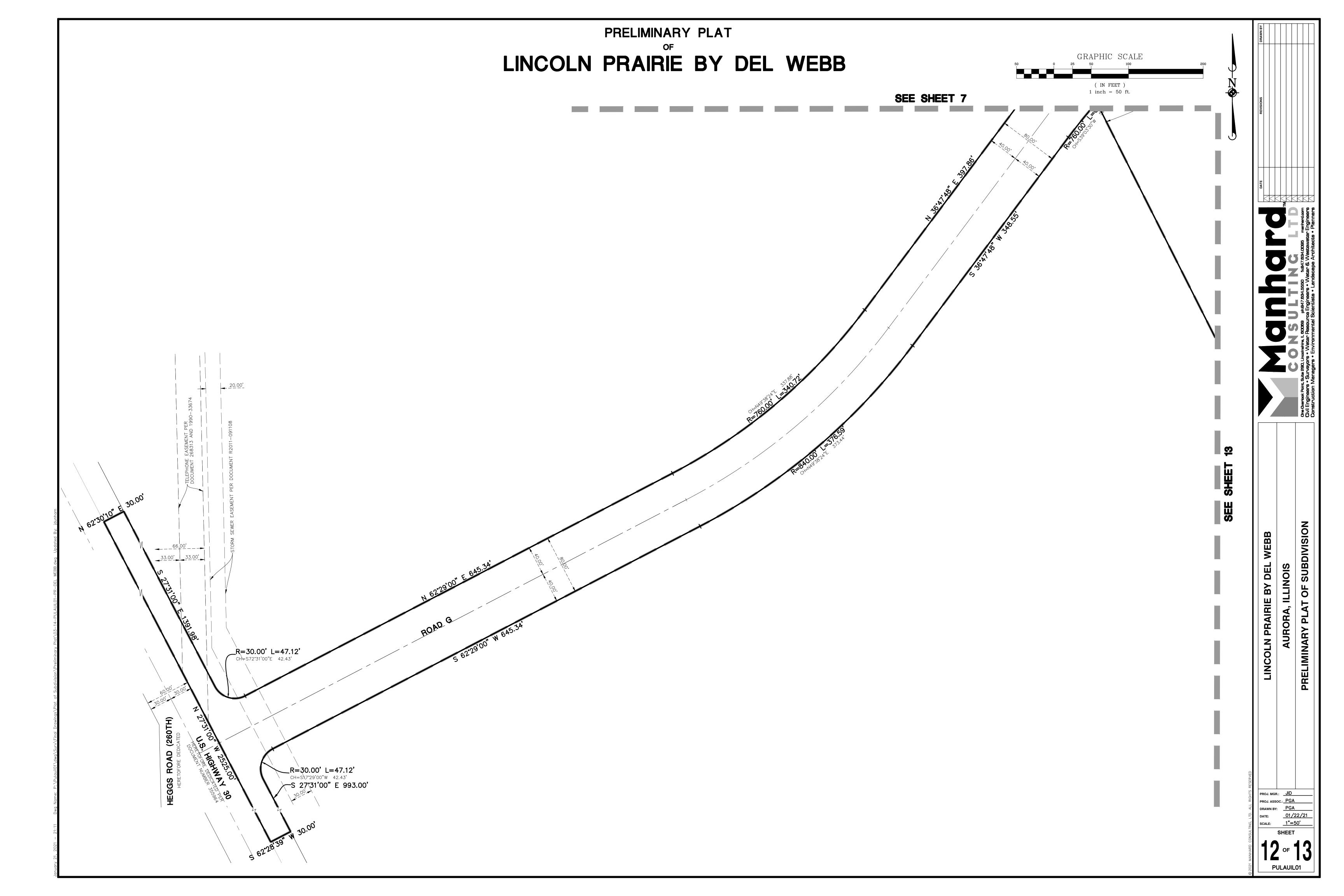












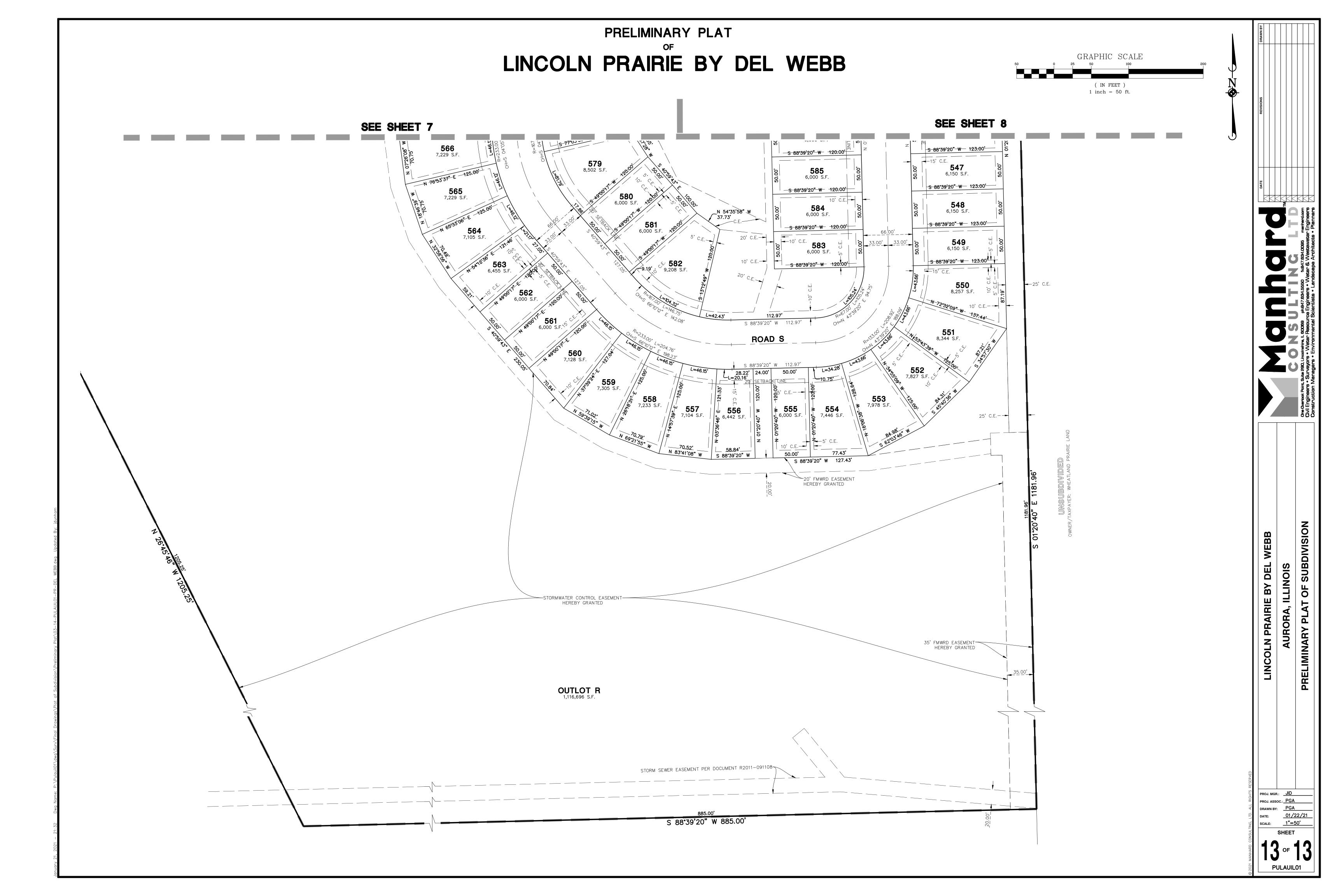


EXHIBIT C GENERAL LAND USE PLAN

January 20, 2021

From: Lincoln Prairie Aurora LLC

6275 State Route 71 Oswego, IL 60543 Phone: 630-330-9317

Email: laurahamman@comcast.net; daveh.hhstone@gmail.com; joehamman0105@gmail.com

dugganjpd@aol.com

To: City of Aurora, Planning and Zoning Division

44 E. Downer Place Aurora, IL 60507 630-256-3080

coaplanning@aurora-il.org

Re: Authorization Letter for: Approximately 520 acres on the SEC of Wolf's Crossing and Eola

Road, East of Route 30, North of 111th Street in Aurora, Illinois

To whom it may concern:

As the record owner of the above-stated property I hereby affirm that I have full legal capacity to authorize Pulte Home Company, LLC, and its representatives, to act as the owner's agent through the Land Use Petition process with the City of Aurora for said property.

Signature:

Lincoln Prairie Aurora LLC, owner

By: Dave Hamman Date: June 20, 2021

One of its Managers

Subscribed and sworn to before me this 20th day of January, 2021.

Notary Signature:

(seal)

OFFICIAL SEAL
JOHN P DUGGAN
NOTARY PUBLIC - STATE OF ILLINOIS
MY COMMISSION EXPIRES:04/01/21

LEGAL DESCRIPTION FOR LINCOLN PRAIRIE BY DEL WEBB SUBDIVISION AURORA, ILLINOIS

THAT PART OF SECTION 18 AND SECTION 17, TOWNSHIP 37 NORTH, RANGE 9 EAST OF THE THIRD PRINCIPAL MERIDIAN, CITY OF AURORA, COUNTY OF WILL, STATE OF ILLINOIS, BEING MORE PARTICULARLY DESCRIBED AS FOLLOWS:

BEGINNING AT THE NORTHWEST CORNER OF THE NORTHWEST QUARTER OF SAID SECTION 17; THENCE NORTH 88 DEGREES 38 MINUTES 25 SECONDS EAST, ALONG THE NORTH LINE OF SAID NORTHWEST QUARTER, A DISTANCE OF 1337.55 FEET TO A LINE BEING 1040.73 FEET WEST OF AND PARALLEL WITH THE WEST LINE OF LAND CONVEYED TO COMMONWEALTH EDISON COMPANY BY WARRANTY DEED RECORDED MAY 24, 1926, AS DOCUMENT 394069; THENCE SOUTH 01 DEGREES 29 MINUTES 20 SECONDS EAST, ALONG SAID PARALLEL LINE, A DISTANCE OF 300.00 FEET TO A LINE BEING 300.00 FEET SOUTH OF AND PARALLEL WITH THE NORTH LINE OF SAID NORTHWEST QUARTER; THENCE NORTH 88 DEGREES 38 MINUTES 25 SECONDS EAST, ALONG SAID PARALLEL LINE, A DISTANCE OF 1040.73 FEET TO THE WEST LINE OF SAID LAND CONVEYED TO COMMONWEALTH EDISON COMPANY; THENCE SOUTH 01 DEGREES 29 MINUTES 20 SECONDS EAST, ALONG SAID WEST LINE, A DISTANCE OF 2347.26 FEET TO THE SOUTH LINE OF SAID NORTHWEST QUARTER; THENCE SOUTH 88 DEGREES 37 MINUTES 27 SECONDS WEST, ALONG SAID SOUTH LINE, A DISTANCE OF 2390.36 FEET TO THE SOUTHWEST CORNER OF SAID NORTHWEST QUARTER; THENCE SOUTH 01 DEGREES 20 MINUTES 40 SECONDS EAST, ALONG THE EAST LINE OF THE SOUTHEAST QUARTER OF SAID SECTION 18, A DISTANCE OF 1181.96 FEET; THENCE SOUTH 88 DEGREES 39 MINUTES 20 SECONDS WEST, A DISTANCE OF 885.00 FEET; THENCE NORTH 26 DEGREES 45 MINUTES 46 SECONDS WEST, A DISTANCE OF 1205.25 FEET TO A POINT ON A NON-TANGENT CURVE; THENCE SOUTHWESTERLY, ALONG A CURVE, CONCAVE TO THE SOUTHEAST, HAVING A RADIUS OF 760.00 FEET, AN ARC DISTANCE OF 60.00 FEET, A CHORD BEARING SOUTH 39 DEGREES 03 MINUTES 30 SECONDS WEST, AND A CHORD DISTANCE OF 59.98 FEET TO A POINT OF TANGENCY; THENCE SOUTH 36 DEGREES 47 MINUTES 48 SECONDS WEST, A DISTANCE OF 348.55 FEET TO A POINT OF CURVATURE; THENCE SOUTHWESTERLY, ALONG A CURVE, CONCAVE TO THE NORTHWEST, HAVING A RADIUS OF 840.00 FEET, AN ARC DISTANCE OF 376.59 FEET, A CHORD BEARING SOUTH 49 DEGREES 38 MINUTES 24 SECONDS WEST, AND A CHORD DISTANCE OF 373.44 FEET TO A POINT OF TANGENCY; THENCE SOUTH 62 DEGREES 29 MINUTES 00 SECONDS WEST, A DISTANCE OF 645.34 FEET TO A POINT OF CURVATURE; THENCE SOUTHERLY, ALONG A CURVE, CONCAVE TO THE EAST, HAVING A RADIUS OF 30.00 FEET, AN ARC DISTANCE OF 47.12 FEET, A CHORD BEARING SOUTH 17 DEGREES 29 MINUTES 00 SECONDS WEST, AND A CHORD DISTANCE OF 42.43 FEET TO A POINT OF TANGENCY, SAID POINT BEING ON A LINE PARALLEL WITH AND 30.00 FEET NORTHEAST OF THE EASTERLY RIGHT OF WAY LINE OF U.S. HIGHWAY 30 PER DOCUMENT 355964; THENCE SOUTH 27 DEGREES 31 MINUTES 00 SECONDS EAST, ALONG SAID PARALLEL LINE, A DISTANCE OF 993.00 FEET; THENCE SOUTH 62 DEGREES 28 MINUTES 39 SECONDS WEST, A DISTANCE OF 30.00 FEET, TO A POINT ON SAID EASTERLY RIGHT OF WAY LINE; THENCE NORTH 27 DEGREES 31 MINUTES 00 SECONDS WEST, ALONG SAID EASTERLY RIGHT OF WAY LINE, A DISTANCE OF 2525.00 FEET; THENCE NORTH 62 DEGREES 30 MINUTES 10 SECONDS EAST, A DISTANCE OF 30.00 FEET TO A POINT ON A LINE BEING PARALLEL WITH AND 30.00 FEET NORTHEAST OF SAID EASTERLY RIGHT OF WAY LINE; THENCE SOUTH 27 DEGREES 31 MINUTES 00 SECONDS EAST, ALONG SAID PARALLEL LINE, A DISTANCE OF 1391.98 FEET TO A POINT OF CURVATURE; THENCE EASTERLY, ALONG A CURVE, CONCAVE TO THE NORTH, HAVING A RADIUS OF 30.00 FEET, AN ARC DISTANCE OF 47.12 FEET, A CHORD BEARING SOUTH 72 DEGREES 31 MINUTES 00 SECONDS EAST, AND A CHORD DISTANCE OF 42.43 FEET TO A POINT OF TANGENCY; THENCE NORTH 62 DEGREES 29 MINUTES 00 SECONDS EAST, A DISTANCE OF 645.34 FEET TO A POINT OF CURVATURE: THENCE NORTHEASTERLY, ALONG A CURVE, CONCAVE TO THE NORTHWEST, HAVING A RADIUS OF 760.00 FEET, AN ARC DISTANCE OF 340.72 FEET, A CHORD BEARING NORTH 49 DEGREES 38 MINUTES 24 SECONDS EAST, AND A CHORD DISTANCE OF 337.88

LEGAL DESCRIPTION FOR LINCOLN PRAIRIE BY DEL WEBB SUBDIVISION AURORA, ILLINOIS

FEET TO A POINT OF TANGENCY: THENCE NORTH 36 DEGREES 47 MINUTES 48 SECONDS EAST, A DISTANCE OF 397.86 FEET TO A POINT OF CURVATURE; THENCE NORTHEASTERLY, ALONG A CURVE, CONCAVE TO THE SOUTHEAST, HAVING A RADIUS OF 840.00 FEET, AN ARC DISTANCE OF 21.16 FEET, A CHORD BEARING NORTH 37 DEGREES 31 MINUTES 06 SECONDS EAST, AND A CHORD DISTANCE OF 21.16 FEET TO A POINT OF NON-TANGENCY; THENCE NORTH 27 DEGREES 23 MINUTES 02 SECONDS WEST, A DISTANCE OF 590.00 FEET; THENCE NORTH 50 DEGREES 12 MINUTES 39 SECONDS WEST, A DISTANCE OF 257.50 FEET; THENCE NORTH 17 DEGREES 53 MINUTES 12 SECONDS WEST, A DISTANCE OF 165.00 FEET; THENCE NORTH 03 DEGREES 52 MINUTES 30 SECONDS EAST, A DISTANCE OF 470.00 FEET; THENCE NORTH 15 DEGREES 58 MINUTES 05 SECONDS WEST, A DISTANCE OF 550.00 FEET; THENCE SOUTH 74 DEGREES 01 MINUTES 55 SECONDS WEST, A DISTANCE OF 150.00 FEET TO A POINT OF CURVATURE; THENCE WESTERLY, ALONG A CURVE, CONCAVE TO THE NORTH, HAVING A RADIUS OF 790.00 FEET, AN ARC DISTANCE OF 295.96 FEET, A CHORD BEARING SOUTH 84 DEGREES 45 MINUTES 51 SECONDS WEST, AND A CHORD DISTANCE OF 294.23 FEET TO A POINT OF TANGENCY; THENCE NORTH 84 DEGREES 30 MINUTES 12 SECONDS WEST 77.56 FEET TO A POINT OF CURVATURE; THENCE SOUTHWESTERLY, ALONG A CURVE, CONCAVE TO THE SOUTHEAST, HAVING A RADIUS OF 30.00 FEET, AN ARC DISTANCE OF 45.25 FEET, A CHORD BEARING SOUTH 52 DEGREES 17 MINUTES 18 SECONDS WEST, AND A CHORD DISTANCE OF 41.08 FEET TO A POINT ON THE EAST RIGHT OF WAY LINE OF EOLA ROAD PER DOCUMENT R2020116928; THENCE NORTHERLY, ALONG SAID EAST RIGHT OF WAY LINE, BEING A CURVE, CONCAVE TO THE WEST, HAVING A RADIUS OF 1090.00 FEET, AN ARC DISTANCE OF 136.34 FEET, A CHORD BEARING NORTH 05 DEGREES 29 MINUTES 48 SECONDS EAST, AND A CHORD DISTANCE OF 136.25 FEET; THENCE SOUTHEASTERLY, ALONG A CURVE, CONCAVE TO THE NORTHEAST, HAVING A RADIUS OF 30.00 FEET, AN ARC DISTANCE OF 45.25 FEET, A CHORD BEARING SOUTH 41 DEGREES 17 MINUTES 42 SECONDS EAST, AND A CHORD DISTANCE OF 41.08 FEET TO A POINT OF TANGENCY; THENCE SOUTH 84 DEGREES 30 MINUTES 12 SECONDS EAST 77.56 FEET TO A POINT OF CURVATURE; THENCE EASTERLY, ALONG A CURVE, CONCAVE TO THE NORTH, HAVING A RADIUS OF 710.00 FEET, AN ARC DISTANCE OF 265.99 FEET, A CHORD BEARING NORTH 84 DEGREES 45 MINUTES 51 SECONDS EAST, AND A CHORD DISTANCE OF 264.44 FEET TO A POINT OF TANGENCY; THENCE NORTH 74 DEGREES 01 MINUTES 55 SECONDS EAST 384.75 FEET TO A POINT OF CURVATURE; THENCE NORTHEASTERLY, ALONG A CURVE, CONCAVE TO THE NORTHWEST, HAVING A RADIUS OF 280.00 FEET, AN ARC DISTANCE OF 78.05 FEET, A CHORD BEARING NORTH 66 DEGREES 02 MINUTES 48 SECONDS EAST, AND A CHORD DISTANCE OF 77.79 FEET TO A POINT OF REVERSE CURVATURE; THENCE EASTERLY, ALONG A CURVE, CONCAVE TO THE SOUTH, HAVING A RADIUS OF 290.00 FEET, AN ARC DISTANCE OF 161.67 FEET, A CHORD BEARING NORTH 74 DEGREES 01 MINUTES 55 SECONDS EAST, AND A CHORD DISTANCE OF 159.58 FEET TO A POINT OF REVERSE CURVATURE; THENCE EASTERLY, ALONG A CURVE, CONCAVE TO THE NORTH, HAVING A RADIUS OF 280.00 FEET, AN ARC DISTANCE OF 78.05 FEET, A CHORD BEARING NORTH 82 DEGREES 01 MINUTES 02 SECONDS EAST, AND A CHORD DISTANCE OF 77.79 FEET TO A POINT OF TANGENCY; THENCE NORTH 74 DEGREES 01 MINUTES 55 SECONDS EAST 10.00 FEET TO A POINT OF CURVATURE; THENCE EASTERLY, ALONG A CURVE, CONCAVE TO THE SOUTH, HAVING A RADIUS OF 840.00 FEET, AN ARC DISTANCE OF 75.70 FEET, A CHORD BEARING NORTH 76 DEGREES 36 MINUTES 49 SECONDS EAST, AND A CHORD DISTANCE OF 75.68 FEET TO A POINT OF NON-TANGENCY; THENCE NORTH 00 DEGREES 18 MINUTES 36 SECONDS WEST, A DISTANCE OF 45.77 FEET; THENCE NORTH 00 DEGREES 18 MINUTES 36 SECONDS WEST, A DISTANCE OF 118.00 FEET; THENCE NORTH 12 DEGREES 24 MINUTES 37 SECONDS EAST, A DISTANCE OF 50.92 FEET; THENCE NORTH 33 DEGREES 53 MINUTES 01 SECONDS EAST, A DISTANCE OF 109.18 FEET; THENCE NORTH 54 DEGREES 13 MINUTES 08 SECONDS EAST, A DISTANCE OF 111.00 FEET; THENCE NORTH 89 DEGREES 41 MINUTES 24 SECONDS EAST, A DISTANCE OF 506.84 FEET; THENCE NORTH 01 DEGREES 18 MINUTES 50 SECONDS

LEGAL DESCRIPTION FOR LINCOLN PRAIRIE BY DEL WEBB SUBDIVISION AURORA, ILLINOIS

WEST, A DISTANCE OF 241.43 FEET, TO A POINT ON THE NORTH LINE OF THE NORTHEAST QUARTER OF SAID SECTION 18; THENCE NORTH 89 DEGREES 10 MINUTES 37 SECONDS EAST, ALONG SAID NORTH LINE, A DISTANCE OF 791.25 FEET TO THE POINT OF BEGINNING.

CONTAINING 12,134,710 SQUARE FEET (278.575 ACRES), MORE OR LESS