Property Research Sheet

Location ID#(s): 71692

As of: 6/24/2020	Researched By: Steve Broadwell
Address: 2795 CHURCH RD	<u>Current Zoning:</u> Unincoporated, Kane County zoning
Parcel Number(s): 15-02-200-045	с С
<u>Size</u> : 1.27 Acres / 55,321 Sq. Ft.	Comp Plan Designation: Commercial
School District: SD 101 - Batavia School District	ANPI Neighborhood: Big Woods Marmion
Park District: FVPD - Fox Valley Park District	
<u>Ward:</u> 1	
Current Land Use	
Current Land Use: Residential: Single Family	AZO Land Use Category: One Family Dwelling (1110)
Number of Buildings: 1	Number of Stories: 1
Building Built In: 1920	Parking Spaces: 2
Total Building Area: 750 sq. ft.	Total Dwelling Units: 1

Zoning Provisions

Unincorporated Property, no current City of Aurora zoning provisions.

Legislative History

The known legislative history for this Property is as follows:

R2005-031 approved on 1/25/2005: ADOPTING THE BIG WOODS MARMION NEIGHBORHOOD PLAN CREATED AS PART OF THE AURORA NEIGHBORHOOD PLANNING INITIATIVE

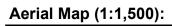
R2010-148 approved on 4/27/2010: RESOLUTION ACCEPTING THE DEDICATION OF A CITY EASEMENT AT 2795 CHURCH ROAD, AURORA TOWNSHIP, ILLINOIS

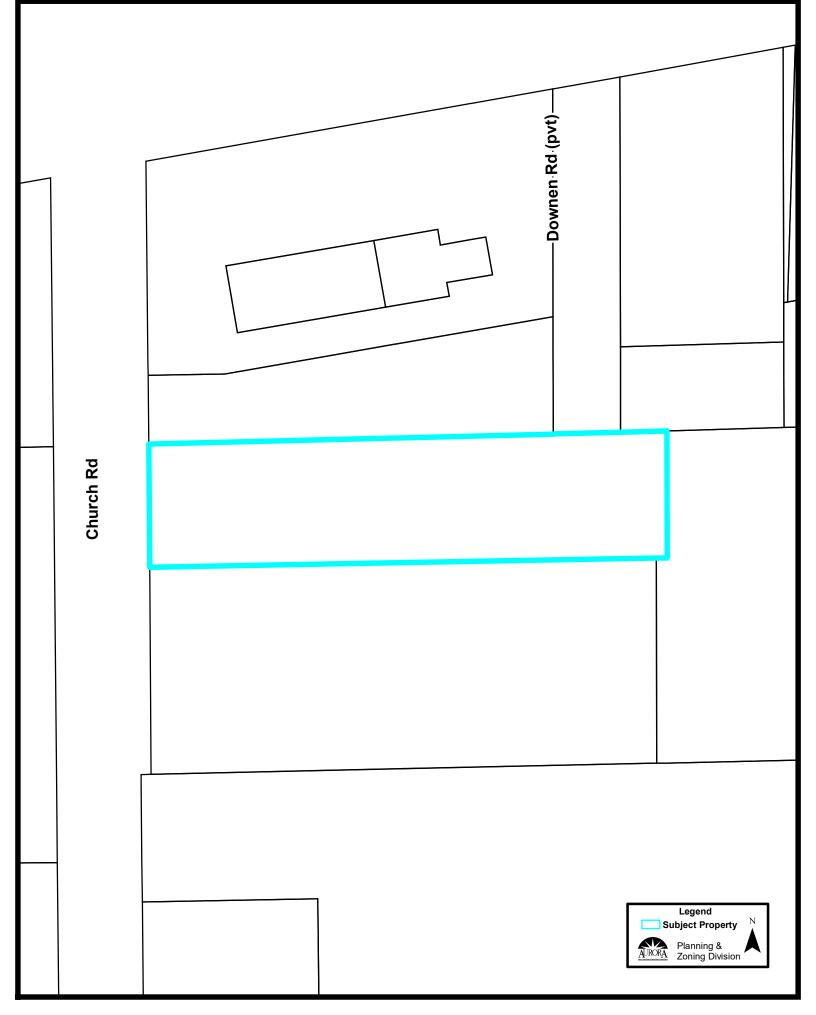
Location Maps Attached:

Aerial Overview Location Map Zoning Map Comprehensive Plan Map

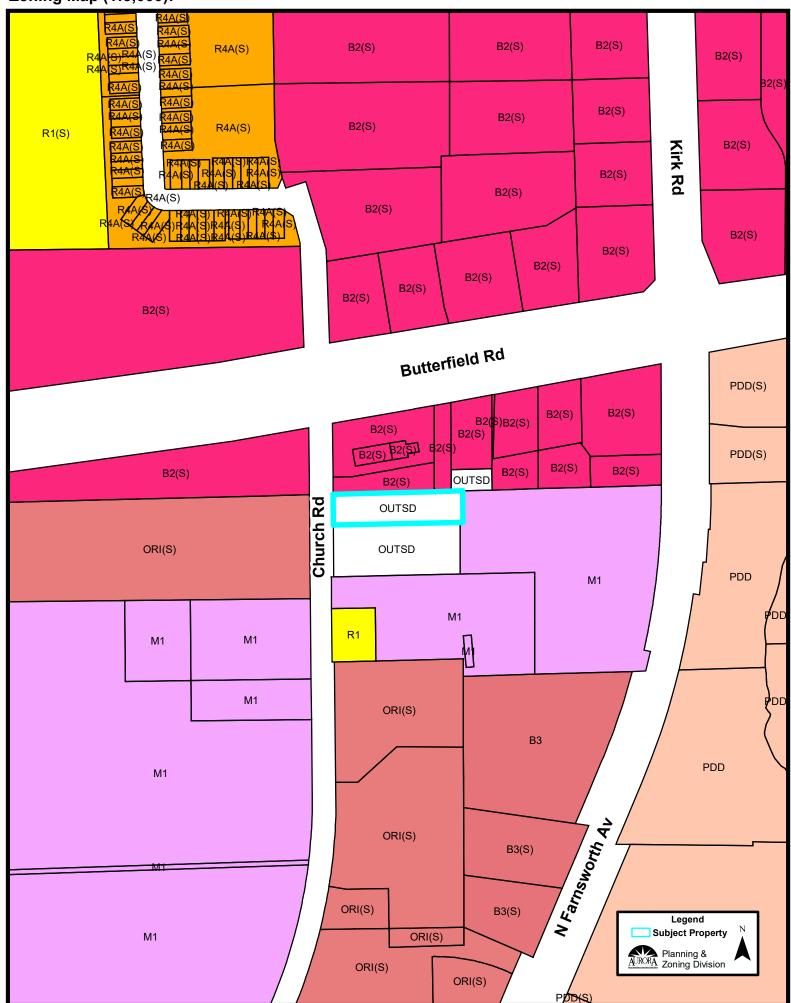
```
Aerial Map (1:1,500):
```







Zoning Map (1:5,000):



Comprehensive Plan (1:5,000):

